



# NICTD West Lake Corridor Project Construction Update

### Week of 11.7.22 and 11.14.22

### Hammond

- Utility Relocation, Sewer & Water
  - o Electrical work at future South Hammond Station.
  - Underground Drainage installation at
    - Conkey Street
  - Watermain Relocation at Conkey Street
    - Roadway/Sidewalk/Monon Trail all closed at intersection.
    - Follow posted detours.
  - 165<sup>th</sup> Street/Blaine Intersection
    - Drainage Installation starting week of 11/14/22.
    - Follow posted detours and attached Maintenance of Traffic sheets.
  - Carrol Street/Lyman Avenue
    - Drainage Installation
    - Follow Posted Detours
- Monon Trail Closure
  - Monon closed from Douglas Street to 173<sup>rd</sup> Street.
- Roadway Work
  - o Pouring concrete at future South Hammond Station (173<sup>rd</sup> Street)
    - Trucking operations on 173<sup>rd</sup> Street, minimal impact to vehicular traffic.
  - Asphalt Paving at future South Hammond Station (173<sup>rd</sup> Street)
    - Trucking operations on 173<sup>rd</sup> Street, minimal impact to vehicular traffic.
  - o Curb and Gutter Pour at Conkey street during week of 11/14/22.
    - Intersection closed, please reference attached detour plans.
- Earthwork
  - Excavation continues at Conkey/Blaine Intersection.
    - Trucking operations through City of Hammond roadways, minimal impact to vehicular traffic.
  - Excavation from Douglas Street to Waltham Street.
    - Trucking operations through City of Hammond roadways, minimal impact to vehicular traffic.
- Future Hammond Station (Station off Sheffield Avenue)
  - Excavation continues at Future Hammond Station

- Trucking operations through City of Hammond roadways, minimal impact to vehicular traffic.
- o Removal of existing utilities
- Installation of underground utilities
- Hanover Street will be permanently closed between Wabash and Sheffield Avenues.
- Dearborn at Gostlin Street will be closed permanently.
- Substructure Work for Bridges, Elevated Structures, and Retaining Walls
  - Michigan/Hohman.
    - Lane Restriction at Michigan/Hohman for the week of November 8th
  - Framing of pier structures at Hohman/Sibley.
  - o Blaine Avenue Retaining Wall
    - Earth excavation and wall construction between Kenwood and 165<sup>th</sup>
      Street
    - On-going through week of November 21<sup>st</sup>.

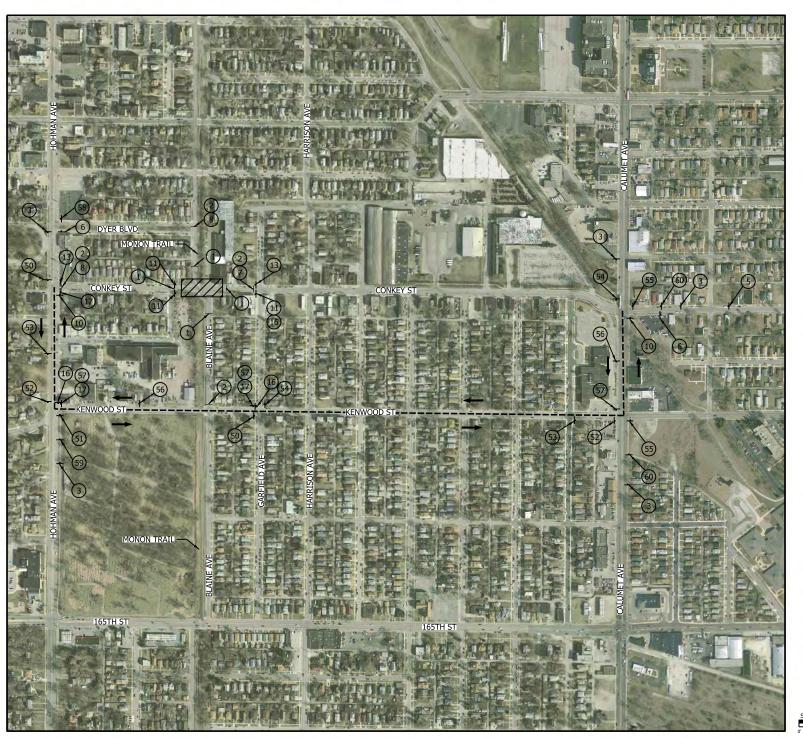
## Munster

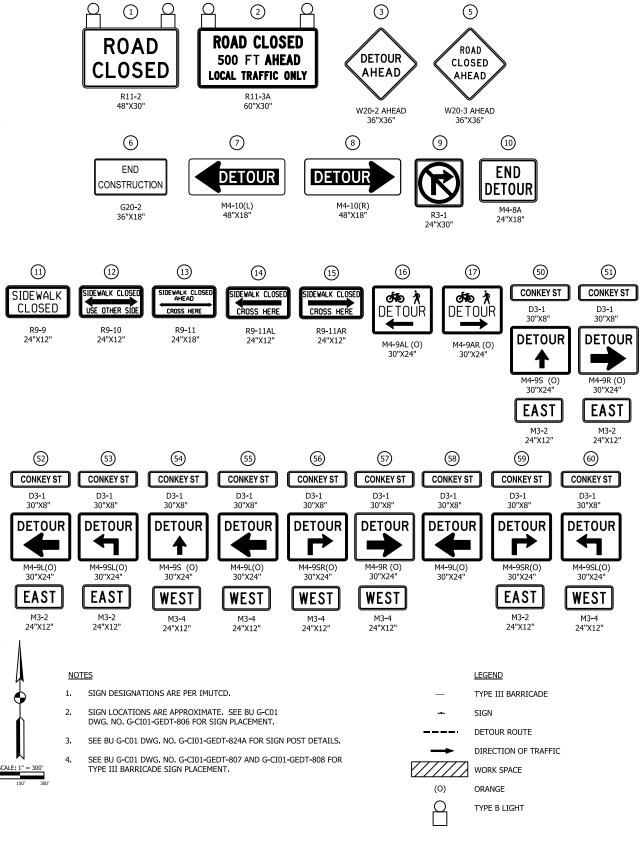
- NIPSCO & Telecommunications Relocations.
- Retaining Wall excavation/framing continues along Manor Ave. North and South of Broadmoor.
  - o Trucking operations through the Town of Munster, minimal impact to vehicular traffic.
- Monon Trail will be closed for the foreseeable future from Little Calumet River to Ridge Road.
- Utility work at Fisher Street
  - Sidewalk North of Fisher Street is currently removed. Please use the shared-use path South of Fisher Street.
- Structure work at the Little Calumet River.
  - o Trucking operations on Manor Avenue, minimal impact to vehicular traffic.
- Structure work to begin South of Fisher Street.
  - o No impact to vehicular traffic.
- Site Excavation at Future Munster-Dyer Station.
  - o Trucking operations along Columbia Avenue in Munster.
- Drainage Installation at Munster-Dyer Station
- Water main Installation at Munster-Dyer West Parking Lot
- Landscape seeding at Munster-Dyer West Parking Lot

#### Dyer

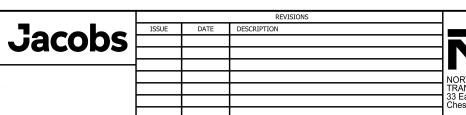
No work anticipated for this time period.

For additional project information please visit: <a href="https://www.nictdwestlake.com">www.nictdwestlake.com</a> or <a href="https://www.fhp-rb.com">www.fhp-rb.com</a>















| EGISTER TO     | BU:       | M-CI01      |
|----------------|-----------|-------------|
| ELYN 3. HACA   |           |             |
| ELGISTER CT.   | DESIGNED: | A. SIPKOVSK |
| PE12200177     | DRAWN:    | S. KOZLOWS  |
| STATE OF       | CHECKED:  | A. SIPKOVSK |
| NDIANA HE      |           |             |
| NDIANA CHARLES | SCALE:    | 1"=300'     |
|                |           |             |

MAINTENANCE OF TRAFFIC

**FINAL RFC PLANS** 

**DETOUR PLAN - CONKEY STREET** 

FOR CONSTRUCTION

27 **OF** 205

M-CI01-MTPL-04

ATE: 4/26/22



1



R9-11AL 24"X12"





R9-11R 24"X18"

7





30"X24"

8



4

30"X24"

9



(5)

6







D3-1 36"x8"





D3-1 36"x8"



30"X24"

MONON TRAIL D3-1 36"x8"

NOTES

SIGN DESIGNATIONS ARE PER IMUTCD.

SIGN LOCATIONS ARE APPROXIMATE. SEE BU G-C01 DWG. NO. G-C101-GEDT-806 FOR SIGN PLACEMENT.

SEE BU G-C01 DWG, NO. G-C101-GFDT-824A FOR SIGN POST DETAILS.

SEE BU G-C01 DWG. NO. G-CI01-GE BARRICADE SIGN PLACEMENT.

LEGEND

TYPE II BARRICADE

DETOUR ROUTE

WORK SPACE

DIRECTION OF TRAFFIC


ORANGE

F.H. PASCHEN **RAGNAR BENSON** JOINT VENTURE

DATE DESCRIPTION **Jacobs** 







| annum,         | BU:       | M-CI01     |
|----------------|-----------|------------|
| YN S. HACH     |           |            |
| EGISTER        | DESIGNED: | J. ROGGAT  |
| PE12200177     | DRAWN:    | J. ROGGAT  |
| SVAVE OF VICE  | CHECKED:  | A. SIPKOVS |
| SOONAL ENGLISH |           |            |
| NOIANA CHILLE  | SCALE:    | 1"=200'    |
|                |           |            |

|           |              | ᆫ |
|-----------|--------------|---|
| BU:       | M-CI01       |   |
|           |              |   |
| DESIGNED: | J. ROGGATZ   |   |
| DRAWN:    | J. ROGGATZ   |   |
| CHECKED:  | A. SIPKOVSKY |   |
|           |              |   |
| SCALE:    | 1"=200'      | ⊢ |

MAINTENANCE OF TRAFFIC DETOUR PLAN MONON TRAIL

31 **OF** 205

M-CI01-MTPL-08

FOR CONSTRUCTION

FINAL RFC PLANS

