



NICTD West Lake Corridor Project Construction Update

Week of 1.3.2023 & 1.9.2023

Hammond

- Closures
 - Sibley Street/Hohman Avenue
 - Closure Begins on 1/4/2023 through 1/20/2023.
 - See Attached Detour.
- Utility Relocation, Sewer & Water
 - o Drainage Removals/Installation
 - Sibley Street (Between Hohman Avenue and First Baptist Church)
 - Working on the closed State Street intersection
 - Follow Posted Detours
 - Future Hammond Gateway Station
 - No impact to vehicular traffic
- Retaining Wall Between Sibley Street and Fayette Street
 - o Receiving Modular Concrete Blocks
 - Trucking Operations through City of Hammond roadways, minimal impact to vehicular traffic.
 - Setting and Backfilling Concrete Blocks
- Monon Trail Closure
 - o Monon closed from Douglas Street to Little Calumet River
 - No connection to Lackawanna Trail.
- Hanover Street will be permanently closed between Wabash and Sheffield Avenues.
- Dearborn at Gostlin Street will be closed permanently.
- Substructure Work for Bridges, Elevated Structures, and Retaining Walls
 - o Michigan/Hohman.
 - Forming Bridge Abutments
 - Driving Production Pile
 - Setting Steel
 - Blaine Avenue Retaining Wall
 - Earth excavation and wall construction between Kenwood and 165th
 Street
 - On-going through weeks of January 3rd and January 9th.

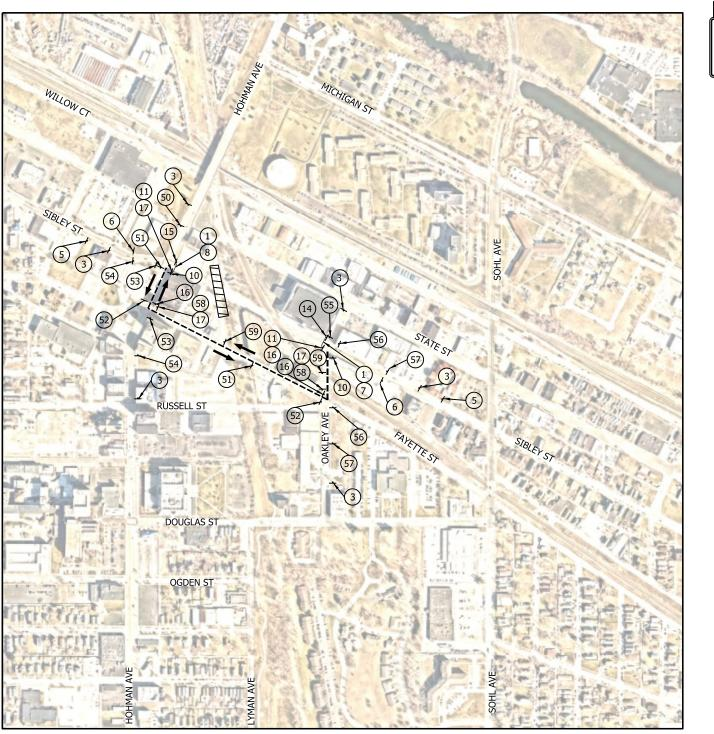
Munster

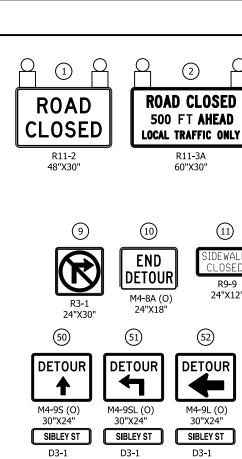
- NIPSCO & Telecommunications Relocations.
- Retaining Wall between Little Calumet River and Broadmoor
 - o Retaining Wall excavation/framing continues along Manor Ave. North and South of Broadmoor.
 - o Trucking operations through the Town of Munster, minimal impact to vehicular traffic.
- Monon Trail will be closed for the foreseeable future from Little Calumet River to Ridge Road.
- Structure work at the Little Calumet River.
 - o Trucking operations on Manor Avenue, minimal impact to vehicular traffic.
- Site Excavation at Future Munster-Dyer Station.
 - o Trucking operations along Columbia Avenue in Munster.
- Site Excavation between Ridge Road and Fisher Street
 - o Trucking operations along Manor, minimal impact to vehicular traffic.
- Utility Relocation: Storm, Sanitary & Water
 - o Drainage Installation near retaining wall between Broadmoor and Little Calumet River.

Dyer

No work anticipated for this time period.

For additional project information please visit: www.nictdwestlake.com or www.fhp-rb.com



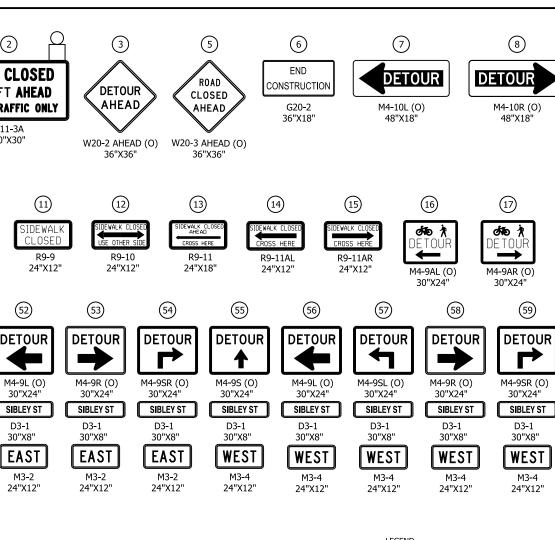


30"X8"

EAST

M3-2

24"X12"



NOTES

30"X8"

EAST

M3-2

24"X12"

- SIGN DESIGNATIONS ARE PER IMUTCD.
- SIGN LOCATIONS ARE APPROXIMATE. SEE BU G-C01 DWG, NO, G-CI01-GEDT-828 FOR SIGN PLACEMENT,
- SEE BU G-C01 DV/G, NO. G-C101-GFDT-820, G-C101-GFDT-821 AND G-CI01-GEDT-822 FOR SIGN POST DETAILS.
- SEE BU G-C01 DWG, NO, G-C101-GFDT-807 AND G-C101-GFDT-808 FOR TYPE III BARRICADE APPLICATION STANDARDS.
- THE CONTRACTOR SHALL MAINTAIN FREE PASSAGE OF PEDESTRIANS ON ONE SIDE OF SIBLEY STREET WHEN PRACTICABLE.
- THE CONTRACTOR MUST PROVIDE ACCESS TO/FROM THE FIRST BAPTIST CHURCH PROPERTY AND PARKING GARAGE OR MAKE ACCOMODATIONS AGREEABLE TO FIRST BAPTIST CHURCH.



DETOUR ROUTE

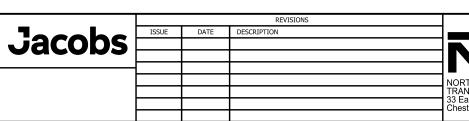
DIRECTION OF TRAFFIC

WORK SPACE

ORANGE

TYPE B LIGHT

F.H. PASCHEN **RAGNAR BENSON** JOINT VENTURE









D. HEALING	BU:	N-CI01
John Co	DESIGNED:	A. SIPKOVSI
6025 D	DRAWN:	S. KOZLOWS
Aratei ~	CHECKED:	A. SIPKOVSI
LEWGHILLE		
T. ENGLIST.	SCALE:	1"=300'
••-		•

			<u>L</u>
	BU:	N-CI01	Γ
]
	DESIGNED:	A. SIPKOVSKY]
	DRAWN:	S. KOZLOWSKI]
^	CHECKED:	A. SIPKOVSKY]
]
	SCALE:	1"=300'	H

MAINTENANCE OF TRAFFIC DETOUR PLAN - SIBLEY STREET

FOR CONSTRUCTION

FINAL RFC PLANS

N-CI01-MTPL-04

14 **OF** 78