



NICTD West Lake Corridor Project Construction Update

Week of 5.1.2023 & 5.8.2023

Hammond

- Closures
 - Russel Street (between Hohman Avenue and Lyman Avenue)
 - Closure is currently active.
 - See Attached Detour.
 - o 165th Street
 - Traffic has been detoured to North half of 165th with one lane in East/West direction.
 - Please see attached lane closure details.
 - Waltham Street
 - Closure from May 8th to 12th
 - See attached detour.
- Utility Relocation, Sewer & Water
 - Drainage Removals/Installation
 - Future Hammond Gateway Station
 - O No impact to vehicular traffic
- Retaining Wall Between Fayette and Douglas Street
 - o Receiving Modular Concrete Blocks
 - Trucking Operations through City of Hammond roadways, minimal impact to vehicular traffic.
 - o Framing for concrete.
 - Setting and Backfilling Concrete Blocks
- Retaining Wall at Blaine between 165th Street and Kenwood Street
 - o Guardrail installation in coming weeks.
- Monon Trail Closure
 - o Monon closed from Douglas Street to Little Calumet River.
 - Closed indefinitely until rail operation has been complete.
 - No connection to Lackawanna Trail.
- Rail Construction
 - Contractor to begin setting rail from South of Douglas Street to Highland Street over the next three.
 - Weekly intersections closures starting at Waltham Street moving South. More information will be distributed as closures are approved.

- Hanover Street will be permanently closed between Wabash and Sheffield Avenues.
- Dearborn at Gostlin Street will be closed permanently.
- Substructure Work for Bridges, Elevated Structures, and Retaining Walls
 - Parkway near Michigan Avenue and Hohman Avenue
 - Steel Erection for Bridge Structures over Sibley Street

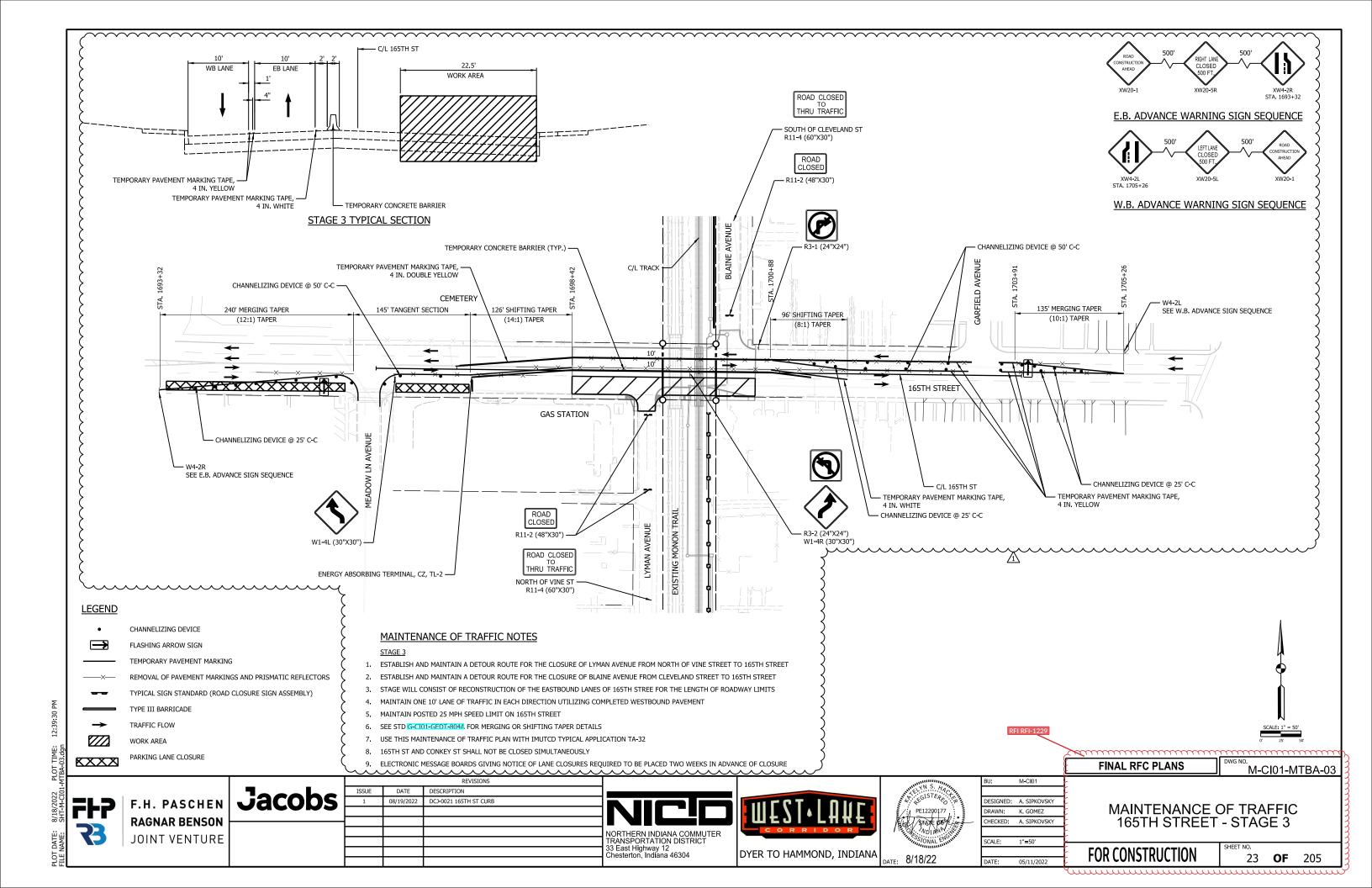
Munster

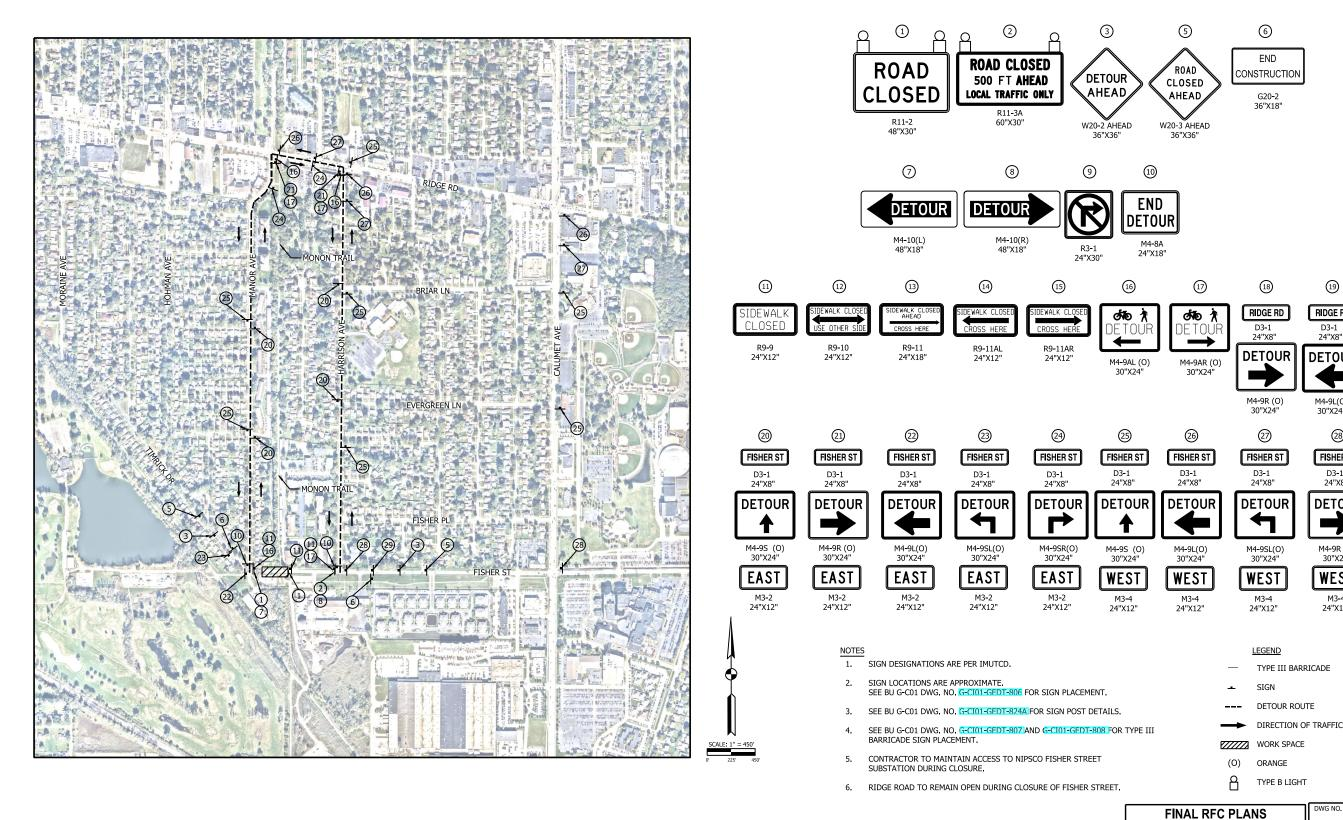
- Closures
 - o Fisher Street
 - Closure from March 27th May 3rd.
 - See attached detour.
- NIPSCO & Telecommunications Relocations.
- Retaining Wall between Little Calumet River and Broadmoor
 - o Retaining Wall excavation/framing/pouring continues along Manor Ave. North and South of Broadmoor.
 - o Trucking operations through the Town of Munster, minimal impact to vehicular traffic.
- Briar Lane
 - o Drainage installation near Monon Trail beginning on 5/1/2023 5/15/2023
 - Residents near work zone have been notified.
- Monon Trail will be closed for the foreseeable future from Little Calumet River to Fisher Street
 - o Closure will last until rail operation is complete from Fisher-Ridge.
 - o Closure will last until retaining walls are complete from Ridge to Little Calumet.
 - o Noise Wall construction on Monon Trail, between Fisher and Ridge, to begin on 5/3/2023.
- Ongoing underground utility installation through mid-April.
- Structure work at the Little Calumet River.
 - Trucking operations on Manor Avenue, minimal impact to vehicular traffic.
- Station Work
 - o Munster-Ridge station
- Utility Relocation: Storm, Sanitary & Water
 - Drainage Installation near retaining wall between Broadmoor and Little Calumet River.
 - Drainage Installation between Fisher Street and Ridge Road along Monon Trail
 - No impact to vehicular traffic
 - o Drainage Installation near CSX track and Superior Avenue.
 - No impact to vehicular traffic

Dyer

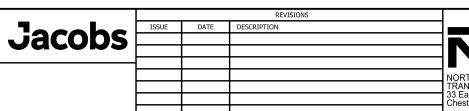
No active work at this time.

For additional project information please visit: www.nictdwestlake.com or www.nictdwestlake.com or www.nictdwestlake.com or www.nictdwestlake.com or





F.H. PASCHEN **RAGNAR BENSON** JOINT VENTURE









	BU:	S-CI05
14.		
in C	DESIGNED:	A. SIPKOVSKY
h	DRAWN:	S. KOZLOWSKI
~ بينا	CHECKED:	A. SIPKOVSKY
E T		
it.	SCALE:	1"=450'

			ᆫ
	BU:	S-CI05	Γ
]
	DESIGNED:	A. SIPKOVSKY]
	DRAWN:	S. KOZLOWSKI	1
~	CHECKED:	A. SIPKOVSKY	1
]
	SCALE:	1"=450'	⊢
			1

MAINTENANCE OF TRAFFIC DETOUR PLAN - FISHER STREET

19

RIDGE RD

D3-1 24"X8"

DETOUR

M4-9L(O) 30"X24"

28)

FISHER ST

D3-1 24"X8"

DETOUR

M4-9R (O)

30"X24"

WEST

24"X12"

FISHER ST

D3-1 24"X8"

DETOUR

M4-9SR(O) 30"X24"

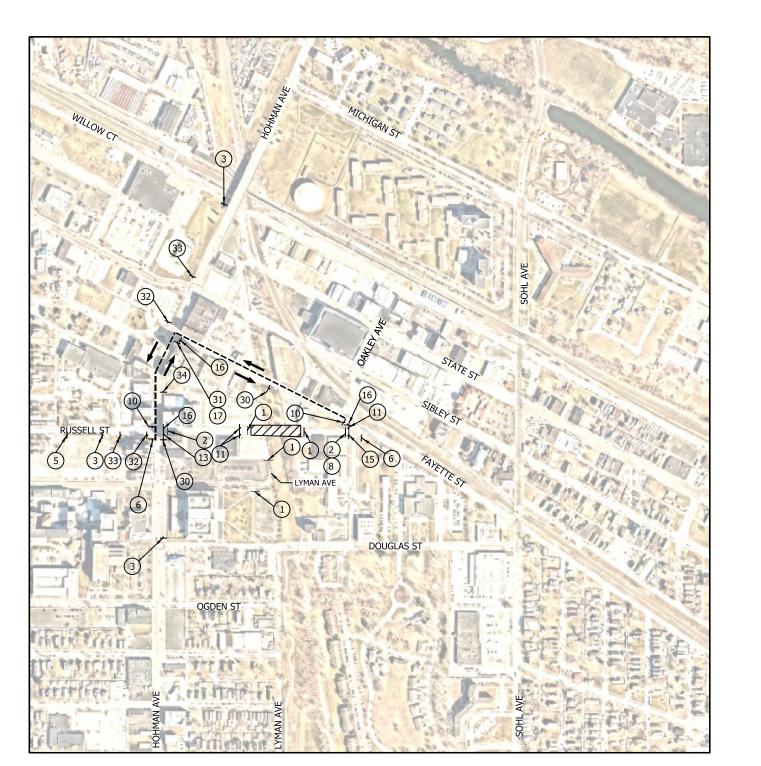
WEST

24"X12"

FOR CONSTRUCTION

12 **OF** 87

S-CI05-MTPL-01







END

DETOUR

M4-8A(O)

24"X18"





SIDEWAL

R9-9

24"X12"

30)

DETOUR

M4-9S (O)

30"X24"

RUSSELL ST

D3-1

30"X8"

EAST

M3-2

24"X12"



12

DEWALK CLO

R9-10

24"X12"

(31)

W20-2 AHEAD (O) W20-3 AHEAD (O) 36"X36" 36"X36"



EWALK CI AHEAD

R9-11

24"X18"

(32)



6

END

G20-2

36"X18"

(14)

R9-11AL

24"X12"



48"X18"



M4-10L (O) 48"X18"

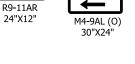


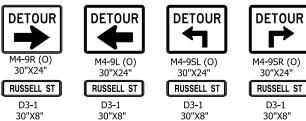
17

ďΝο

Ø\$0 ₹

M4-9AR (O) 30"X24^{*}"





EAST M3-2 24"X12"

EAST M3-2 24"X12" EAST M3-2

24"X12"

EAST

M3-2 24"X12"

34)

NOTES

- 1. SIGN DESIGNATIONS ARE PER IMUTCD.
- SIGN LOCATIONS ARE APPROXIMATE. SEE BU G-C01 DWG NO. G-CI01-GEDT-801, G-CI01-GEDT-802, AND G-CI01-GEDT-803 FOR SIGN PLACEMENT.
- 3. SEE BU G-C01 DWG NO. G-CI01-GFDT-820, G-CI01-GFDT-821 AND T-822 FOR SIGN POST DETAILS.
- SEE BU G-C01 DWG NO. G-C101-GEDT-807 AND G-C10 TYPE III BARRICADE APPLICATION STANDARDS.
- THE CONTRACTOR SHALL MAINTAIN FREE PASSAGE OF PEDESTRIANS ON ONE SIDE OF RUSSELL STREET WHEN PRACTICABLE.
- RUSSELL STREET IS CURRENTLY A ONE-WAY STREET EASTBOUND. PRIOR TO ANY WORK SPACE CLOSURES ON RUSSELL STREET, CONVERT TO TWO-WAY AND PLACE THE PROPOSED SIGNS AS SHOWN ON THE 'SIGNING AND PAVEMENT MARKING' PLAN FOR RUSSELL STREET
- LYMAN AVENUE IS THE ONLY OUTLET FROM THE FEDERAL PLAZA PARKING LOT. SEE DWG NOS. N-CI05-MTPL-07 AND N-CI05-MTPL-08 FOR LOT DETOUR INFORMATION.

LEGEND

TYPE III BARRICADE

SIGN

DETOUR ROUTE

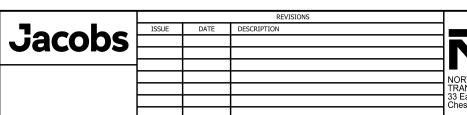
DIRECTION OF TRAFFIC

WORK SPACE

ORANGE

TYPE B LIGHT

F.H. PASCHEN **RAGNAR BENSON** JOINT VENTURE









IN S. HACO	BU:	N-CI05
AN 3. HACA		
(G131ER)() (S)	DESIGNED:	A. SIPKOV
	DRAWN:	S. KOZLO
STATE OF	CHECKED:	A. SIPKOV
NDIANA MELL		
NDIANA ENGLES	SCALE:	1"=300'
T/00		

		ᆫ
BU:	N-CI05	
]
DESIGNED:	A. SIPKOVSKY]
DRAWN:	S. KOZLOWSKI]
CHECKED:	A. SIPKOVSKY]
]
SCALE:	1"=300'	⊢

MAINTENANCE OF TRAFFIC DETOUR PLAN - RUSSELL STREET

FINAL RFC PLANS

N-CI05-MTPL-02

