



NICTD West Lake Corridor Project Construction Update

Week of 10.17.2023 & 10.24.2023

<u>Hammond</u>

- Closures
 - Russel Street (between Hohman Avenue and Lyman Avenue)
 - Russel Street is closed at West Lake Corridor
 - Follow posted detour.
 - State Street
 - Closure is currently active.
 - Willow Court is open.
 - o Douglas Street
 - Full Closure is currently active until 11/12/2023.
 - See attached detour plan.
 - Sheffield Avenue
 - Full Closure to begin 10/23/2023 through 11/19/2023.
 - See attached detour plan.
- Utility Relocation, Sewer & Water
 - Drainage Removals/Installation
 - Future Hammond Gateway Station
 - No impact to vehicular traffic
 - Sheffield Avenue
 - See attached detour to Sheffield Avenue.
 - Douglas Street Drainage Installation
 - See attached detour to Douglas Street.

Monon Trail Closure

- Monon closed from 173rd Street to Little Calumet River & Waltham Street to Douglas Street.
 - Closed indefinitely until rail operation has been completed/pedestrian bridge is installed.
 - No connection to Lackawanna Trail.
- Rail Construction
 - o Track work ongoing from 80/94 to Waltham.
 - No impact to vehicular. Equipment will cross intersections with roadway flagger.
 - o Track work from Future Hammond Station to Sheffield Ave

For additional project information please visit: www.nictdwestlake.com or www.fhp-rb.com

- See attached detour plan.
- Track work ongoing at Douglas Street
 - See attached detour plan.
- Hanover Street will be permanently closed between Wabash and Sheffield Avenues.
- Dearborn at Gostlin Street will be closed permanently.
- On-going fence installation from Waltham to 165th Street.
 - No impact to vehicular traffic.

Substructure Work for Bridges, Elevated Structures, and Retaining Walls

- Bridge over State Street
 - Install waterproofing on bridge deck.
 - No impact to vehicular traffic.
- o Bridge over Sibley Street
 - Install waterproofing on bridge deck.
 - No impact to vehicular traffic.
- o Bridge erection over CSX Railroad (near Sheffield & Hanover)
 - Install waterproofing on bridge deck.
 - No impact to vehicular traffic.
- o Bridge over Hohman Avenue
 - Installing waterproofing starting 10/19/2023.
 - No impact to vehicular traffic.
- o Bridge over Willow Court
 - Concrete deck work starting 10/25/2023.
 - No impact to vehicular traffic.

Munster

- Closures
 - o Manor Avenue (Between Ridge Road and Broadmoor Avenue) Closure Active
 - See attached detour.
- Retaining Wall between 45th Street and Superior Ave
 - o Backfill of retaining wall. Installing geopiers.
 - o Trucking operations through the Town of Munster, minimal impact to vehicular traffic.
- Retaining Wall/Structure between Fisher Street and 45th Street
 - o Retaining Wall work continues.
 - o Crane being assembled starting 10/17/23, for structure erection.
 - o No impact to vehicular traffic.
- Fisher Ridge along Monon Trail
 - Rail Contractor is stockpiling stone ballast near South Street along Monon trail.
 Rail Contractor currently welding and setting rail.
- Monon Trail will be closed for the foreseeable future from Little Calumet River to Fisher Street
 - o Closure will last until rail operation is complete from Fisher-Ridge.
 - Closure will last until retaining walls are complete from Ridge to Little Calumet.

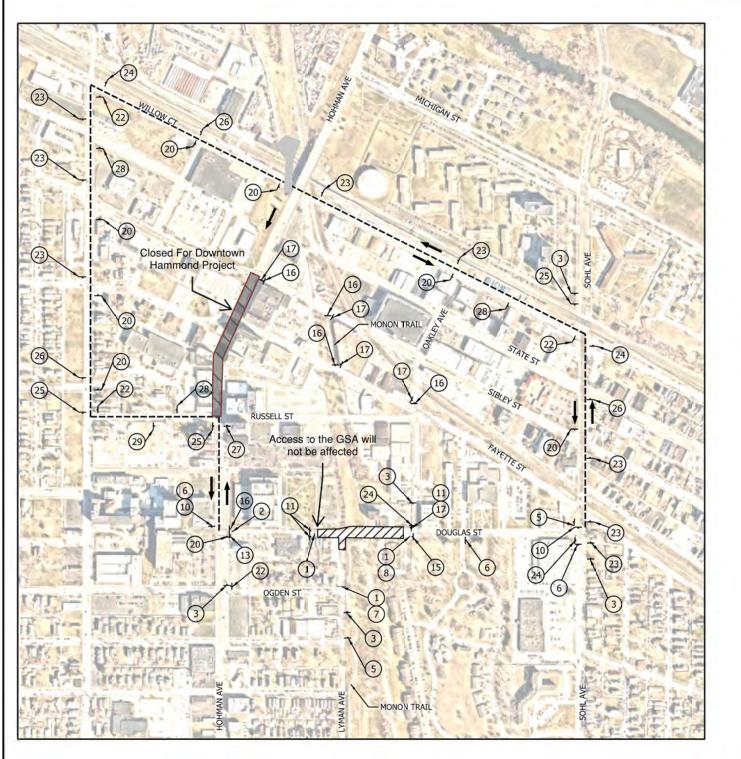
For additional project information please visit: www.nictdwestlake.com or www.fhp-rb.com

- Structure work at the Little Calumet River.
 - o Crane has been assembled for Bridge over Little Calumet River.
- Station Work
 - o Munster-Ridge station
 - Electrical work ongoing.
 - Station parking lot grading and pond excavation.
- Utility Relocation: Storm, Sanitary & Water
 - o Drainage installation on Manor Avenue (Between Broadmoor and Ridge) and within future Munster-Ridge Parking Lot.
 - See attached Manor Avenue closure.
- Munster-Dyer East Parking Lot
 - o Pump Station Construction
 - Concrete work ongoing

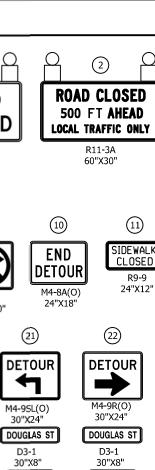
<u>Dyer</u>

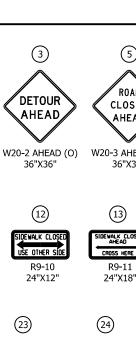
- Munster-Dyer West Parking Lot
 - o Continue excavation, grading and drainage at West lot and pond.
 - No impact to vehicular traffic.

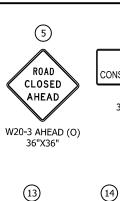
For additional project information please visit: www.nictdwestlake.com or www.fhp-rb.com













R9-11AL

24"X12"

(25)

DETOUR

M4-9R(O)

30"X24"

DOUGLAS ST

D3-1

30"X8"





SIDEWALK CLÓS

R9-11AR

24"X12"

26)

30"X24"

DOUGLAS ST

D3-1

30"X8"

M3-4

24"X12"

48"X18"



M4-10R (O) 48"X18"

Ø₹o

DETOÚ

27)

17) **₫** \$ DETOUR

(28)

DETOUR

M4-9AL (O)

M4-9AR (O) 30"X24[`]"

30"X24^{*}"

DETOUR



DOUGLAS ST D3-1

EAST

M3-2 24"X12" M4-9S(O) 30"X24"

30"X8"

WEST M3-4 24"X12" DOUGLAS ST D3-1 30"X8"

M4-9L(O)

30"X24"

WEST M3-4

24"X12"

WEST WEST M3-4 24"X12"

DETOUR DETOUR M4-9SL(O)

M4-9L(O) 30"X24'

D3-1

30"X8"

EAST

M3-2

24"X12"

M4-9SR(O) 30"X24" DOUGLAS ST DOUGLAS ST

D3-1 30"X8"

EAST M3-2

24"X12"

29

NOTES

M3-2

- SIGN DESIGNATIONS ARE PER IMUTCD.
- SIGN LOCATIONS ARE APPROXIMATE. SEE BU G-C01 DWG NO. G-CI01-GEDT-801, G-CI01-GEDT-802, AND G-CI01-GEDT-803 FOR SIGN PLACEMENT.
- SEE BU G-C01 DWG NO. G-CI01-GEDT-820, G-CI01-GEDT-821 AND G-CI01-GEDT-822 FOR SIGN POST DETAILS.
- THE CONTRACTOR SHALL MAINTAIN FREE PASSAGE OF PEDESTRIANS ON ONE SIDE OF DOUGLAS STREET WHEN PRACTICABLE.
- SEE BU G-C01 DWG NO. G-CI01-GEDT-807 AND G-CI01-GEDT-808 FOR TYPE III BARRICADE APPLICATION STANDARDS.

LEGEND

TYPE III BARRICADE

SIGN

DETOUR ROUTE

DIRECTION OF TRAFFIC

WORK SPACE

(0)ORANGE

TYPE B LIGHT

DETOUR

M4-9SR(O) 30"X24"

DOUGLAS ST D3-1

30"X8" WEST

M3-4 24"X12"

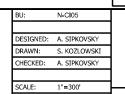
N-CI05-MTPL-01

F.H. PASCHEN **RAGNAR BENSON** JOINT VENTURE

DESCRIPTION **Jacobs**







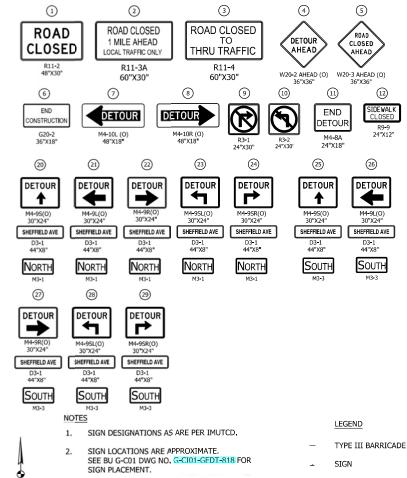
MAINTENANCE OF TRAFFIC **DETOUR PLAN - DOUGLAS STREET**

FOR CONSTRUCTION

OF

33 East Highway 12 Chesterton, Indiana 46304







SEE BU G-C01 DWG NO. G-C101-GEDT-R20 FOR SIGN POST DETAILS.

CONTRACTOR SHALL NOT CLOSE HOHMAN AND SHEFFIELD AT THE SAME TIME UNLESS APPROVED BY THE HAMMOND CITY ENGINEER OR DESIGNEE.

DETOUR ROUTE

DIRECTION OF TRAFFIC

WORK SPACE

ORANGE

(0) **FINAL RFC PLANS** N-CI04-MTPL-01

F.H. PASCHEN **RAGNAR BENSON** JOINT VENTURE

Jacobs DESCRIPTION





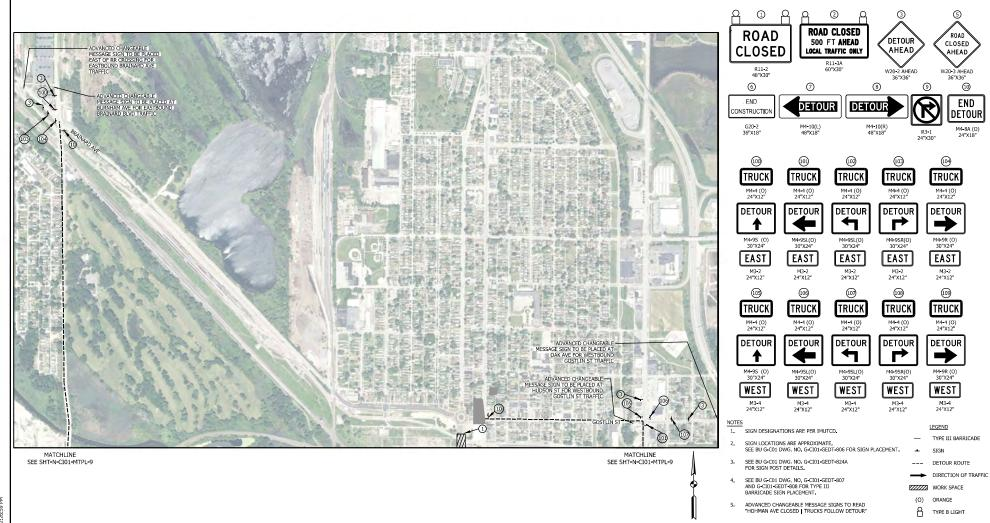


	BU:
	THERIENE THANNS
	SCALE:

NOR
A. SIPKOVSKY
S, KUMAR
A. SEPKOVSKY
1"=300"

MAINTENANCE OF TRAFFIC DETOUR PLAN - SHEFFIELD AVENUE

FOR CONSTRUCTION



F.H. PASCHEN **RAGNAR BENSON** JOINT VENTURE

Jacobs DESCRIPTION



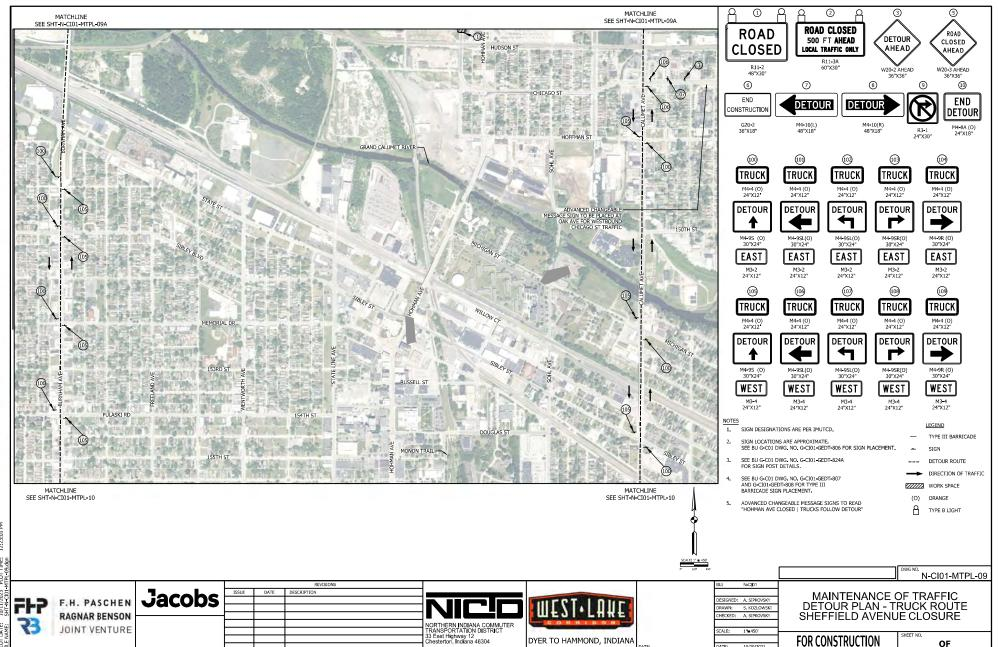


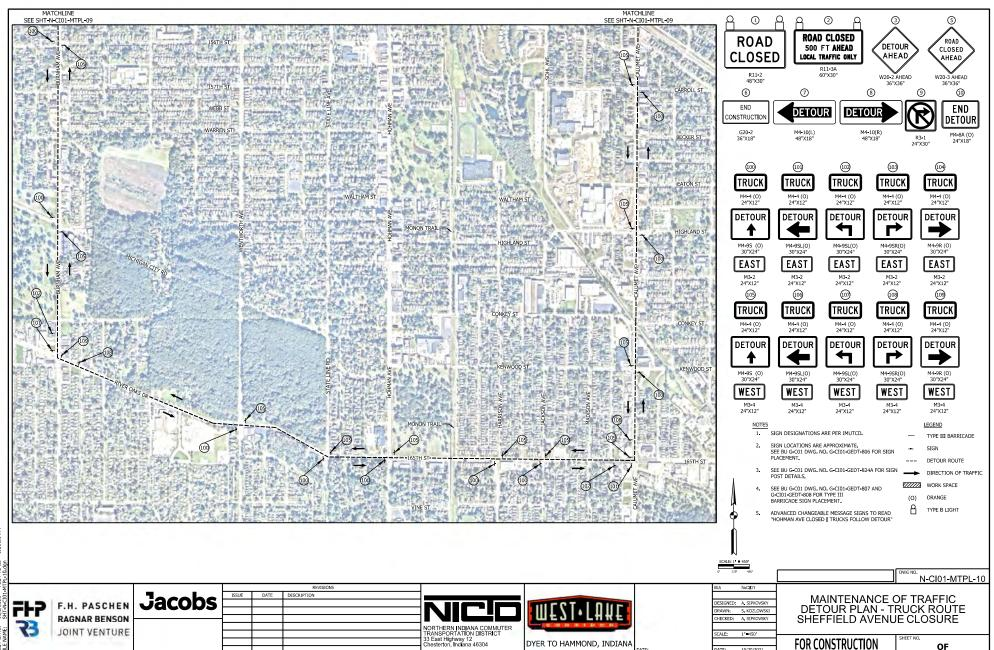
DESIGNED: A, SIPKOVSKY CHECKED: A, SIPKOVSKY SCALE: 1"=450"

MAINTENANCE OF TRAFFIC DETOUR PLAN - TRUCK ROUTE SHEFFIELD AVENUE CLOSURE

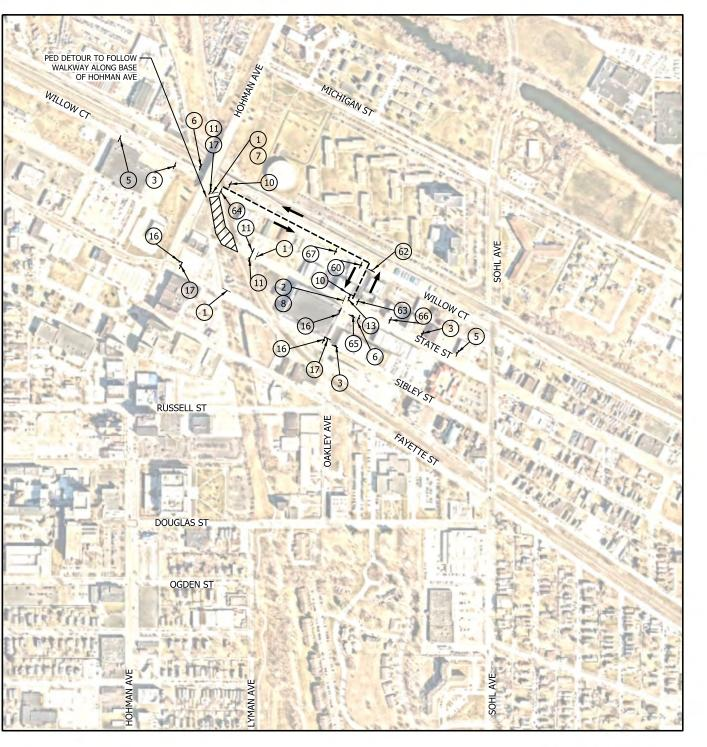
FOR CONSTRUCTION

N-CI01-MTPL-09A





DYER TO HAMMOND, INDIANA





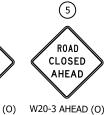








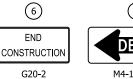
36"X36"



36"X36"

13)









M4-10L (O) 48"X18"

M4-10R (O) 48"X18"





61

DETOUR

1

D3-1

24"X8"

WEST

M3-4

24"X12"





(11)



R9-10 24"X12"

12



63)

DETOUR

M4-9R (O)

30"X24"

STATE ST



64)

DETOUR

M4-9S (O)

30"X24"

STATE ST

24"X12"

14)





30"X24"



30"X24["]

60)

30"X24"

24"X30"



M4-9R (O) M4-9S (O) 30"X24" STATE ST







M4-9L (O) 30"X24" STATE ST



M3-4

24"X12"





M3-4 24"X12"





65)

DETOUR

M4-9SL(O)

30"X24"

STATE ST

D3-1

24"X8"



66)

30"X24"

D3-1

24"X8"

WEST

M3-4

24"X12"

STATE ST

M4-9SR(O) 30"X24"

67

DETOUR

STATE ST D3-1 24"X8"

EAST M3-2

24"X12"

NOTES

- SIGN DESIGNATIONS ARE PER IMUTCD.
- SIGN LOCATIONS ARE APPROXIMATE. SEE BU G-C01 DWG, NO. G-CI01-GEDT-828 FOR SIGN PLACEMENT.
- SEE BU G-C01 DWG. NO. G-C101-GFDT-820, G-C101-GFDT-821 AND G-CI01-GEDT-822 FOR SIGN POST DETAILS.
- SEE BU G-C01 DWG, NO, G-C101-GFDT-807 AND G-C101-GFDT-808 FOR
- THE CONTRACTOR SHALL MAINTAIN FREE PASSAGE OF PEDESTRIANS ON ONE SIDE OF STATE STREET WHEN PRACTICABLE.
- TRAFFIC SIGNALS AT STATE ST AND WILLOW CT TO BE BAGGED DURING CLOSURE OF STATE ST.

LEGEND

TYPE III BARRICADE

SIGN

DETOUR ROUTE

DIRECTION OF TRAFFIC



WORK SPACE **ORANGE**


TYPE B LIGHT

F.H. PASCHEN **RAGNAR BENSON** JOINT VENTURE

DATE DESCRIPTION **Jacobs**







DAVID AND	BU:	N-CI01
DAVID HEALT		
GISTER	DESIGNED:	A. SIPKOVSK
12100025	DRAWN:	S. KOZLOWS
TATE OF	CHECKED:	A. SIPKOVSK
VDIANA HELL		
VOIANA CHERT	SCALE:	1"=300'
1/21		

			L
	BU:	N-CI01	Γ
]
	DESIGNED:	A. SIPKOVSKY]
	DRAWN:	S. KOZLOWSKI]
^	CHECKED:	A. SIPKOVSKY]
]
	SCALE:	1"=300'	H

MAINTENANCE OF TRAFFIC DETOUR PLAN - STATE STREET

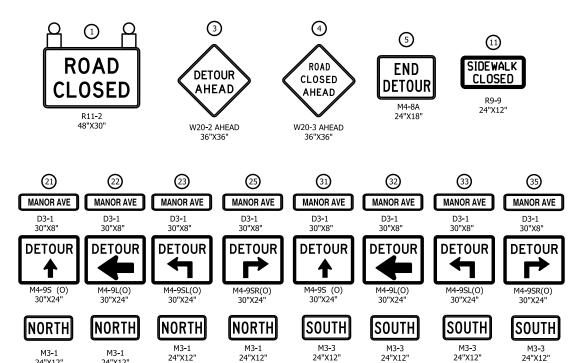
FOR CONSTRUCTION

FINAL RFC PLANS

15 **OF** 78

N-CI01-MTPL-05







M3-1 24"X12"

SIGN DESIGNATIONS ARE PER IMUTCD.

M3-1 24"X12"

- SIGN LOCATIONS ARE APPROXIMATE. SEE BU G-C01 DWG. NO. G-CI01-GEDT-806 FOR SIGN PLACEMENT.
- SEE BU G-C01 DWG. NO. G-CI01-GEDT-824A FOR SIGN POST DETAILS.

24"X12"

- SEE BU G-C01 DWG. NO. G-CI01-GEDT-807 AND G-CI01-GEDT-808 FOR TYPE III BARRICADE SIGN PLACEMENT.
- 5. THIS DETOUR WILL BE USED FOR MANOR AVE RECONSTRUCTION.

LEGEND

TYPE III BARRICADE

DETOUR ROUTE

DIRECTION OF TRAFFIC

WORK SPACE

(0) ORANGE

TYPE B LIGHT

F.H. PASCHEN **RAGNAR BENSON** JOINT VENTURE

Jacobs







	BU:	S-RD07	Γ
]
	DESIGNED:	S.TALLAMRAJU]
	DRAWN:	P.STEPANOVIC]
<u>.</u>	CHECKED:	J.SPAIN	1
			1
	SCALE:	1"=300'	ŀ
			1

MAINTENANCE OF TRAFFIC DETOUR PLAN - MANOR AVENUE

FOR CONSTRUCTION

FINAL RFC PLANS

8 **OF** 66

S-RD07-MTPL-02