

NICTD West Lake Corridor Project Construction Update

Week of 12.18.2023 & 12.25.2023

<u>Hammond</u>

- Closures
 - Russel Street (between Hohman Avenue and Lyman Avenue)
 - Russel Street is closed at West Lake Corridor
 - Follow posted detour.
 - State Street
 - Closure is currently active.
 - Willow Court is open.
- Utility Relocation, Sewer & Water
 - Utility Installation
 - Future Hammond Gateway Station
 - No impact to vehicular traffic
- Monon Trail Closure
 - o Monon closed from 173rd Street to Little Calumet River
 - Closed indefinitely until rail operation has been completed/pedestrian bridge is installed.
 - No connection to Lackawanna Trail.
- Rail Construction
 - Track work ongoing from 80/94 to 173rd Street.
 - No impact to vehicular. Equipment will cross intersections with roadway flagger.
 - o Track work from Future Hammond Station to Sheffield Ave
 - Contractor working near Sheffield with no vehicular impact.
- Hanover Street will be permanently closed between Wabash and Sheffield Avenues.
- Dearborn at Gostlin Street will be closed permanently.
 - No impact to vehicular traffic.
- Substructure Work for Bridges, Elevated Structures, and Retaining Walls
 - o Bridge over IHB Railroad (Between State Street and Willow Court)
 - Setting bridge structure Mid-January.
 - No impact to vehicular traffic.
 - o Bridge erection over CSX Railroad (near Sheffield & Hanover)
 - Install waterproofing on bridge deck.
 - No impact to vehicular traffic.

For additional project information please visit: www.nictdwestlake.com or www.fhp-rb.com

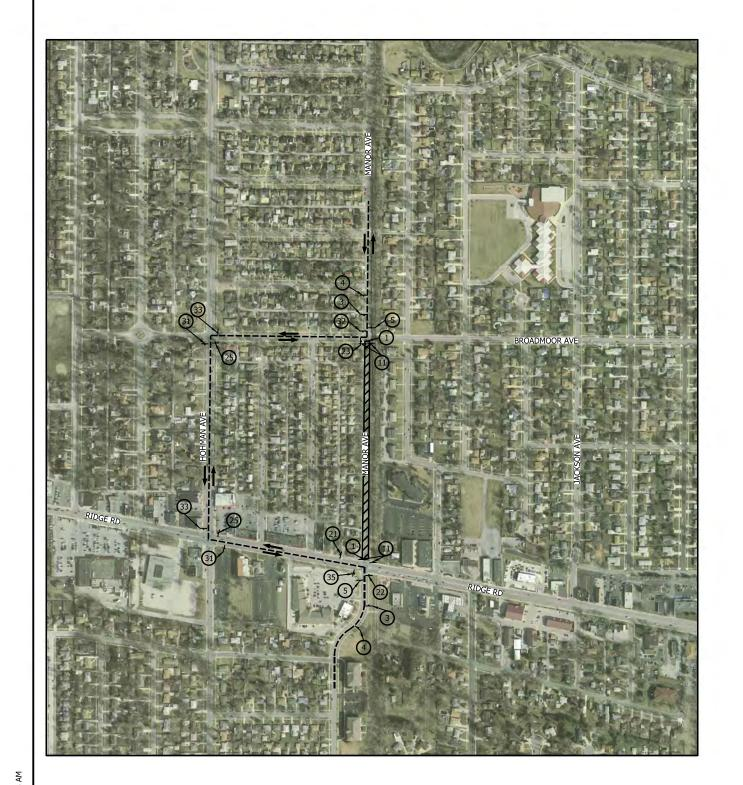
Bridge over Hohman Avenue

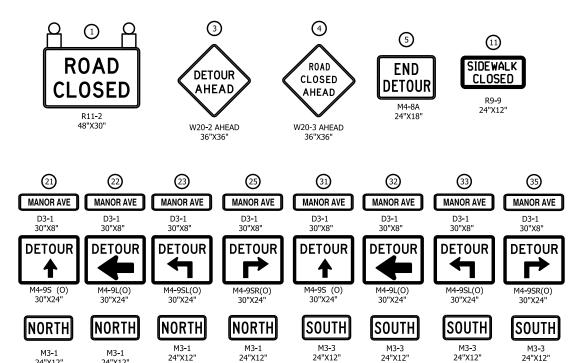
- Installing waterproofing on bridge deck.
 - No impact to vehicular traffic.
- o Bridge over Willow Court
 - Installing waterproofing on bridge deck.
 - No impact to vehicular traffic.

Munster

- Closures
 - o Manor Avenue (Between Ridge Road and Broadmoor Avenue) Closure Active
 - See attached detour.
- Retaining Wall between 45th Street and Superior Ave
 - o Backfill of retaining wall.
 - o Trucking operations through the Town of Munster, minimal impact to vehicular traffic.
- Retaining Wall/Structure between Fisher Street and 45th Street
 - o Retaining Wall work continues.
 - o No impact to vehicular traffic.
- Monon Trail will be closed for the foreseeable future from Little Calumet River to Fisher Street
 - o Closure will last until rail operation is complete from Fisher-Ridge & Ridge to Little Calumet
- Structure work at the Little Calumet River.
 - o Bridge Erection and Site Grading ongoing.
- Station Work
 - o Munster-Ridge station
 - Electrical work ongoing.
 - Landscaping work ongoing.
- Munster-Dyer East Parking Lot
 - o Pump Station Construction
 - Concrete work ongoing

For additional project information please visit: www.nictdwestlake.com or www.fhp-rb.com







M3-1 24"X12"

SIGN DESIGNATIONS ARE PER IMUTCD.

M3-1 24"X12"

- SIGN LOCATIONS ARE APPROXIMATE. SEE BU G-C01 DWG. NO. G-CI01-GEDT-806 FOR SIGN PLACEMENT.
- SEE BU G-C01 DWG. NO. G-C101-GFDT-824A FOR SIGN POST DETAILS.

24"X12"

- SEE BU G-C01 DWG. NO. G-CI01-GEDT-807 AND G-CI01-GEDT-808 FOR TYPE III BARRICADE SIGN PLACEMENT.
- 5. THIS DETOUR WILL BE USED FOR MANOR AVE RECONSTRUCTION.

LEGEND

TYPE III BARRICADE

DETOUR ROUTE

DIRECTION OF TRAFFIC

WORK SPACE

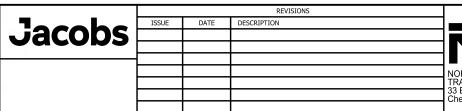
(0) ORANGE

TYPE B LIGHT

FINAL RFC PLANS

S-RD07-MTPL-02











S. TALLA	
PE10809037 STATE OF WDIAN ONAL	
12/21/2022	

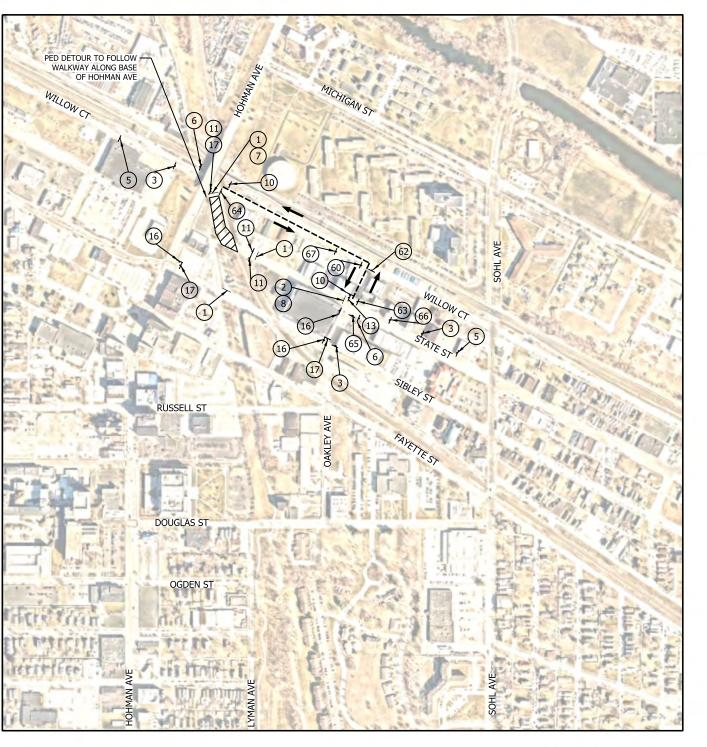
BU:	S-RD07	Ī
		l
DESIGNED:	S.TALLAMRAJU	l
DRAWN:	P.STEPANOVIC	l
CHECKED:	J.SPAIN	l
		l
SCALE:	1"=300'	ŀ
		1

MAINTENANCE OF TRAFFIC DETOUR PLAN - MANOR AVENUE

FOR CONSTRUCTION

8 **OF** 66

DYER TO HAMMOND, INDIANA











DETOUR AHEAD

W20-2 AHEAD (O)

36"X36"

12



W20-3 AHEAD (O) 36"X36"

13)

R9-11

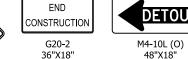






M4-10L (O)





48"X18"



24"X30" 60)

M4-9R (O)

30"X24"

STATE ST

D3-1

24"X8"



24"X18"

61

1

M3-4

24"X12"

NOTES



(11)





24"X18"

63)

D3-1

24"X8"

WEST

M3-4

24"X12"



R9-11AL 24"X12"



66)

DETOUR

24"X12"

M4-9AL (O)

30"X24"

OND X M4-9AR (O) 30"X24["]

17)

62



M4-9S (O) 30"X24" STATE ST







M4-9L (O) STATE ST D3-1



M3-4 24"X12"



M4-9S (O) 30"X24" STATE ST STATE ST D3-1



64)

DETOUR



65)

DETOUR

M4-9SL(O)

30"X24"

STATE ST

D3-1



M4-9SR(O)

30"X24"





67

DETOUR

M4-9SR(O)

30"X24"

STATE ST

D3-1

24"X12"

24"X12"

- SIGN DESIGNATIONS ARE PER IMUTCD.
- SIGN LOCATIONS ARE APPROXIMATE. SEE BU G-C01 DWG, NO. G-CI01-GEDT-828 FOR SIGN PLACEMENT.
- SEE BU G-C01 DWG. NO. G-C101-GFDT-820, G-C101-GFDT-821 AND -CI01-GFDT-822 FOR SIGN POST DETAILS.
- SEE BU G-C01 DWG, NO, G-C101-GFDT-807 AND G-C101-GFDT-808 FOR
- THE CONTRACTOR SHALL MAINTAIN FREE PASSAGE OF PEDESTRIANS ON ONE SIDE OF STATE STREET WHEN PRACTICABLE.
- TRAFFIC SIGNALS AT STATE ST AND WILLOW CT TO BE BAGGED DURING CLOSURE OF STATE ST.

LEGEND

M3-4

24"X12"

- TYPE III BARRICADE
- SIGN
- DETOUR ROUTE
- DIRECTION OF TRAFFIC



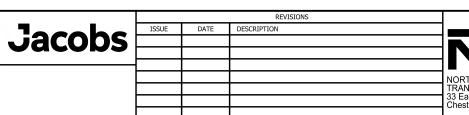




TYPE B LIGHT


WORK SPACE

F.H. PASCHEN **RAGNAR BENSON** JOINT VENTURE









20.	BU:	N-CI01
	DESIGNED:	A. SIPKOVSKY
0.1	DRAWN:	S. KOZLOWSKI
	CHECKED:	A. SIPKOVSKY
STATE OF THE STATE		
ining.	SCALE:	1"=300'

			L
	BU:	N-CI01	
	DESIGNED:	A. SIPKOVSKY	
	DRAWN:	S. KOZLOWSKI	
~	CHECKED:	A. SIPKOVSKY	
	SCALE:	1"=300'	⊢

MAINTENANCE OF TRAFFIC DETOUR PLAN - STATE STREET

FOR CONSTRUCTION

FINAL RFC PLANS

15 **OF** 78

N-CI01-MTPL-05