

Environmental Mitigation

NICTD has committed to specific mitigation measures that are intended to reduce the adverse effects of NICTD's West Lake Corridor Project. The information below summarizes the mitigation measures that the FTA and NICTD committed to in the 2018 Final Environmental Impact Statement / Record of Decision.

The progress and status of each environmental commitment is provided below. This information will be updated on the West Lake Corridor Project website on a quarterly basis, at a minimum.

Should you have questions about items on this list, please call 219-296-6004 or email project.email@nictdwestlake.com.

Number	Public Transportation Requiring Mitigation	Mitigation Measures	Mitigation Status
1	Existing Transit System	Minimize disruption to the existing transit service to the extent reasonably feasible.	Bi-weekly notifications are provided to the project website, http://www.nictdwestlake.com/construction/. Any potential impacts to the existing SSL ridership and/or other transit organizations are communicated by NICTD's Manager of Customer Service and Communications. Impacts have been minimized to the extent possible and coordination is ongoing.
2	Work Zone Traffic Control	Coordinate with transit authorities to develop work zone traffic control plans.	Maintenance of Traffic Plans have been submitted to the local municipalities for review and approval. Municipalities coordinate directly with transit authorities.
3	Lane Closures and Detours	Provide advance warning for lane closures and detours.	Maintenance of Traffic Plans have been submitted to the local municipalities for review and approval. Lane closure and detour requests are submitted to the municipalities two weeks prior to anticipated closures. Message boards are provided as necessary. Additionally, bi-weekly updates are provided on the project website.
4	Construction Updates	Issue construction updates and post to Project website.	Bi-weekly notifications are provided to the project website http://www.nictdwestlake.com/construction/



Number	Public Transportation Requiring Mitigation	Mitigation Measures	Mitigation Status
5	Hotline	Establish 24-hour construction hotline.	QR codes are included on project signage throughout the project corridor. The QR codes lead to the project website which includes the 24-hour construction hotline (219.296.6004).
6	Public Information	Prepare materials with information about construction.	Bi-weekly notifications and Quarterly Newsletters are posted to project website at http://www.nictdwestlake.com/construction/.
7	Public Information	Assign staff to serve as liaisons between the public and contractors during construction.	NICTD and the Design Builder have assigned dedicated liaisons to the project.
8	Temporary Transit Stop Closures and Detours	Post information at bus stops and regional transit centers indicating temporary stop closures or detour details.	As part of the Public Outreach Plan, approved 4/8/22, NICTD has placed notices in public spaces including NICTD facilities. NICTD notices are present at various locations (along the Monon Trail footpath and bus stop in the form of "A" frame signs or hanging signs) throughout the project corridor.
9	Metra Notifications	Publish information in advance on Metra's website and in its on-board brochure.	Currently, nothing has been published on Metra's website as there have been no service interruptions as a result of this project.

Number	Freight Rail Requiring Mitigation	Mitigation Measures	Mitigation Status
10	Third-party Agreements	Third-party agreements will be executed for use of property not owned by CSX, NS, or IHB.	Third party agreements for use of properties not owned by IHB, NS, or CSX, are being secured on as needed basis. Construction agreements are in place with IHB and CSX (for construction in several locations) and final





Number	Freight Rail Requiring Mitigation	Mitigation Measures	Mitigation Status
			agreements with CSX are in process for work at the south end of the project.
11	Construction Staging Plans	Develop construction staging plans that will be submitted for approval by the freight railroad entities.	Construction staging plans have been submitted to railroad agencies and have been incorporated as part of railroad agreements.
12	Construction Sequencing	Work with affected freight rail entities to sequence construction to reduce effects on freight rail.	Ongoing coordination efforts between the project team and the freight rail companies include project specific meetings. This constant coordination will continue throughout the course of construction.
13	Railroad Flagging	Use flaggers to allow freight rail operations to continue during construction.	The project team has been working with the freight rail companies and requesting flaggers for all work requiring flagging assistance.

Number	Bicycle and Pedestrian Requiring Mitigation	Mitigation Measures	Mitigation Status
14	Bicycle and Pedestrian Protection	Fencing will be provided to prohibit pedestrians and bicyclists from crossing the track where east-to-west facilities do not exist or where NICTD deems fencing important for safety.	Project design landscaping plans reflect the guideway fencing that has been requested by NICTD to prohibit pedestrian access. These landscaping plans include guideway fencing to restrict pedestrian access in specific areas for safety purposes. Fencing is being installed per plans.
15	Bicycle and Pedestrian Access	All railroad-highway grade crossings will include east- to-west pedestrian access to maintain the sidewalk network's existing continuity.	Project design plans include intersection plans to provide at grade pedestrian crossings for the provision of a continuous sidewalk network in the communities.



Number	Bicycle and Pedestrian Requiring Mitigation	Mitigation Measures	Mitigation Status
16	Signage	Signs will be provided at Russell Street and the Project directing bicyclists and pedestrians to the north or south.	Project design plans include pedestrian signage at Russell Street to direct bicyclists and pedestrians to the north and south.
17	Crossings and Other Restrictions	A plan to manage the closure of pedestrian crossings and other restrictions on nonmotorized transportation facilities will be developed for construction.	Maintenance of Traffic Plans have been submitted to the local municipalities for review and approval. These plans address closures of pedestrian crossings and other restrictions on nonmotorized transportation facilities. Signage is provided at locations where changes have been made.
18	Temporary Closures	Alternative crossings will be provided for temporary crosswalk closures.	Alternative crossings are included in the Maintenance of Traffic Plans that have been developed and submitted to the municipalities for review and approval. Signage is provided at locations where changes have been made.
19	Accessibility	Sidewalks and crosswalks will be required to meet minimum standards for accessibility and to be free of slipping and tripping hazards.	Required standards have been incorporated into the design plans and are being constructed to comply.
20	Temporary Protection	Special facilities such as temporary handrails, fences, barriers, ramps, and walkways will be implemented to maintain bicyclist and pedestrian safety as needed.	No temporary or special facilities are currently anticipated. If special circumstances arise, the Contractor will implement temporary or special facilities.
21	Debris Management	A plan for appropriate access provisions in the work zone, traffic control plans, and best management practices (BMPs) to manage debris will be developed for construction.	Traffic control is addressed in Maintenance of Traffic Plans prepared for the Project. Best Management Practices (BMP) to manage debris during construction are found in the Comprehensive Environmental Protection Plan (CEPP), Appendix C (Contaminated Media Management Plan) and Appendix D (Hazardous Waste Operations, Safety and Health Plan); and the Stormwater Pollution Prevention Plan (SWPPP). BMP's are being implemented and monitored by the



Number	Bicycle and Pedestrian Requiring Mitigation	Mitigation Measures	Mitigation Status
			Contractor and NICTD's Construction Manager throughout the course of construction.

Number	Traffic Requiring Mitigation	Mitigation Measures	Mitigation Status
22	Agency Coordination	NICTD will coordinate with agencies having jurisdiction over and/or maintenance responsibility for affected roadways as well as emergency services and school districts regarding railroad-highway grade crossings, road closures, and changes to the roadway network connectivity.	Communities have reviewed the design plans. Regular meetings with communities continue. Maintenance of Traffic (MOT) plans have been developed and reviewed by the communities. The DB Team is implementing the MOT plans.
23	Existing Traffic Signals	Existing traffic signal at Sheffield Avenue and Main Street in Munster and Dyer will be upgraded to accommodate the parking lot driveway as a fourth leg to the intersection.	Traffic signal plans were developed in the Project Construction Plans that reflect the 4th leg of the intersection.
24	173 rd Street & Harrison Avenue	Intersection of 173rd Street and Harrison Avenue near South Hammond Station will be restriped to provide a shared left-turn/through lane and a right-turn lane to maintain acceptable LOS.	Re-striping for the designated configuration is included in the design plans.
25	Traffic Operations at Hohman Ave and Chicago Street	Traffic operations of the roundabout at Hohman Avenue and Chicago Street being built by the City of Hammond near Hammond Gateway Station will be monitored by the City of Hammond.	The roundabout is complete. The City of Hammond will monitor traffic operations.



Number	Traffic Requiring Mitigation	Mitigation Measures	Mitigation Status
26	Russell Street	Signalized intersections within 200 feet of the railroad- highway grade crossings will be upgraded to include traffic signal interconnection with the rail warning system. Russell Street in Hammond will be converted to a two-way street from Hohman Avenue to Lyman Avenue and from the Project track to Oakley Avenue. Signs will direct pedestrians and bicyclists to safe crossings. The traffic signal, signage, and striping at Hohman Avenue and Russell Street will be modified accordingly.	Ridge Road traffic signal has been tied-into the rail warning system. Russell Street has been converted to two-way traffic. There is no signal at Hohman and Russell but signage will be installed to indicate the new two-way configuration east of Hohman along Russell St.
27	Work Zone Traffic	Work zone traffic-control plans will be coordinated with agencies having jurisdiction over and/or maintenance responsibility for affected roadways as well as emergency services and will identify requirements for maintaining access to businesses and medical and emergency facilities.	Maintenance of Traffic and Transportation Management Plans have been submitted to the local municipalities for review and approval. Advanced notifications are submitted to the municipalities prior to any closures or detours. The Municipalities coordinate directly with transit authorities. Contractor maintains access to businesses and medical and emergency facilities during construction.
28	Lane Closures	Lane closures required for construction will be limited to off-peak hours of traffic operation to the extent feasible.	Maintenance of Traffic and Transportation Management Plans have been submitted to the local municipalities for review and approval. Lane closures required for construction have been reviewed and approved by the local municipalities.
29	Traffic Detours	Traffic detours will be restricted to maximum durations through the contract and work zone traffic-control plans.	Traffic detours have been limited to only necessary durations in order to minimize impacts.
30	Congestion and Access Impacts	NICTD will make improvements to four intersections to reduce congestion and access impacts; Sheffield Avenue and Main Street (upgraded traffic signal), 173rd Street and Harrison Avenue (striped to include right-turn lane), Russell Street and Hohman Avenue (modified traffic signal), and new roundabout in	All noted intersection improvements have been accommodated with the exception of a signal modification at Hohman and Russel as there is no signal that exists there. This signal will not be added as part of this project. Signage and pavement markings were modified at that intersection for the revised street configuration.



Number	Traffic Requiring Mitigation	Mitigation Measures	Mitigation Status
		Hammond (monitored by the City of Hammond for traffic operations).	
31	Roadway Construction and Detours	NICTD will coordinate with the jurisdictional agency of the roadway regarding the construction and detour plan.	Maintenance of Traffic and Transportation Management Plans have been submitted to the local municipalities, the jurisdictional agencies, for review and approval.

Number	Parking Requiring Mitigation	Mitigation Measures	Mitigation Status
32	Parking Overspill	NICTD will work with municipalities to address the potential for parking to spill over onto nearby streets from new stations in Dyer, Munster and Hammond. Mitigation measures by the municipalities will include the use of signs and enforcement of parking restrictions. All NICTD parking lots can be expanded should demand exceed capacity.	Coordination with municipalities is ongoing. Parking lots are designed to allow for future expansion when demand warrants.
33	Parking Restrictions During Construction	Work zone traffic-control plans will be coordinated with the agency having jurisdiction over the road, as appropriate. Advance warning for parking restrictions will be provided in accordance with the work zone traffic-control plans.	Maintenance of Traffic and Transportation Management Plans have been submitted to the local municipalities for review and approval. Advanced signage is posted prior to any parking restrictions.
34	Station Parking Lots	NICTD will collaborate with community stakeholders, local elected officials, and the state and county transportation departments on proposed station parking lots.	NICTD has provided parking lot design plans to the local municipalities for review and approval. Coordination is ongoing.





Number	Land Use and Zoning Requiring Mitigation	Mitigation Measures	Mitigation Status
35	Land Use and Zoning	Where the alternative would be incompatible with existing zoning designations, NICTD will work with local officials during the engineering phase to make the alternative compatible, to the extent feasible and practical, with the intended purposes and design standards of the applicable zoning.	NICTD is required to provide a specific number of parking spaces pursuant to its Full Funding Grant Agreement (FFGA) with the FTA. Designs at all parking lots and grade crossings comply with local ordinances to the extent feasible, considering site constraints and parking requirements. Parking islands requested by Munster have been incorporated where possible; however, a number of these islands were removed to accommodate the required number of parking spaces per the FFGA.
36	Maintenance and Protection of Traffic Plan	NICTD will develop a Maintenance and Protection of Traffic Plan to address disruptions to travel.	Maintenance of Traffic and Transportation Management Plans have been submitted to the local municipalities for review and approval. These plans address disruptions to travel. Once approved, signs are posted at the locations impacted.
37	Visual Changes, Noise & Vibration Levels, Dust, and Fumes	BMPs for minimizing visual changes, noise and vibration levels, dust, and fumes due to traffic detours, staging areas, and maintaining safety of construction sites will be implemented.	BMPs are being implemented in accordance with the Comprehensive Environmental Protection Plan and its subplans. These include the Contaminated Media Management Plan, the Hazardous Waste Operations, Safety and Health Plan, the Dust Control and Odor Control Plan, the Off-road Diesel Equipment Emission Control Plan and the Construction Noise and Vibration Management Plan.





Number	Land Acquisition and Displacement Requiring Mitigation	Mitigation Measures	Mitigation Status
38	Land Acquisition and Displacement	Acquisition and displacements will be done in accordance with the Uniform Relocation Assistance and Real Property Acquisition Policies Act of 1970 (42 USC § 4601).	All property owners have been contacted and NICTD completed the purchase of properties and is finalizing easement agreements. All actions are conducted according to the Uniform Relocation Assistance and Real Property Acquisition Policies Act of 1970.
39	Advisory Assistance	Relocation advisory assistance will be provided to eligible persons.	Relocation advisory assistance has been provided according to the Uniform Relocation Assistance and Real Property Acquisition Policies Act of 1970.
40	Notice	Ample notice will be given to those being relocated. Minimum 90 days written notice to vacate prior to requiring possession.	All property owners have been contacted and NICTD completed the purchase of properties and is finalizing easement agreements. All actions are conducted according to the Uniform Relocation Assistance and Real Property Acquisition Policies Act of 1970.
41	Reimbursement	Reimbursement for moving and reestablishment expenses will be provided. NICTD retains this obligation.	Reimbursement is being provided to eligible parties according to the Uniform Relocation Assistance and Real Property Acquisition Policies Act of 1970.
42	Relocation Planning & Services	Relocation planning and services will be provided to businesses. NICTD retains this obligation.	All businesses to be relocated have been contacted and relocation services have been provided according to the Uniform Relocation Assistance and Real Property Acquisition Policies Act of 1970.
		NICTD will continue proactive communication, coordination, and engagement with local community organizations to work with displaced business owners to:	
43	Land Acquisition and Displacement	Identify preferred relocation options and prepare for a smooth transition to a new location for both the business and its employees; and	All actions are conducted according to the Uniform Relocation Assistance and Real Property Acquisition Policies Act of 1970.



Number	Land Acquisition and Displacement Requiring Mitigation	Mitigation Measures	Mitigation Status
44	Public Information	Provide information to the communities where businesses will be displaced about the businesses' new locations, with transit options to access the new business location and/or other options to meet their needs.	All actions are conducted according to the Uniform Relocation Assistance and Real Property Acquisition Policies Act of 1970.
45	Restoration of Properties Temporarily Affected by Construction	NICTD will restore properties affected through a temporary easement to an acceptable pre- construction condition following construction activities, in accordance with the individual easement agreements.	All actions are conducted according to the Uniform Relocation Assistance and Real Property Acquisition Policies Act of 1970. Properties will be returned to acceptable pre-construction condition in accordance with this policy.
46	Displacement of Businesses and Residents	Displaced businesses and residents will be relocated in accordance with the Uniform Act. NICTD will continue to coordinate with affected residents, businesses, and community facilities to identify strategies to minimize the effects on the employees and customers of the displaced businesses.	All offer packages were presented with all required state and federal documentation. A mutually agreeable vacating time was identified through the process. NICTD is working diligently to resolve business relocations and have provided assistance to businesses to complete relocations. All relocation offers have been accepted.

Number	Socioeconomics and Economic Development Requiring Mitigation	Mitigation Measures	Mitigation Status
47	Socioeconomics and Economic Development	Mitigation will include identifying and promoting redevelopment, infill, and economic-development opportunities as well as proactive policies to relocate businesses near their existing location to offset any potential loss of property tax revenue.	The Regional Development Authority (RDA), in partnership with NICTD, has worked with municipalities to establish Transit Development Districts (TDD) in each community. These have been the subject of public meetings as well. See https://www.nwitdd.com.





Number	Socioeconomics and Economic Development Requiring Mitigation	Mitigation Measures	Mitigation Status
48	Coordination with Individual Businesses	NICTD will coordinate with individual businesses to ensure that critical business activities are not disrupted and that reasonable access during regular operating hours is maintained.	The Maintenance of Traffic and Transportation Management Plans identify individual business that will have potential impacts and provides the types of notifications that will be distributed to those businesses. This includes but is not limited to verbal and written communications.
49	Notification of Property Owners, Businesses and Residences	NICTD will notify property owners, businesses, and residences of major construction activities on a real-time basis.	The Maintenance of Traffic and Transportation Management Plans identify individual business, property owners and residents that will have potential impacts and provides the types of notifications that will be distributed. This includes but is not limited to verbal and written communications.
50	Coordination with Utility Companies	NICTD will coordinate with the affected utility companies to minimize disruption of service.	Bi-weekly coordination meetings are conducted with the utility companies to schedule and minimize disruptions of service.

Number	Neighborhoods and Community Resources Requiring Mitigation	Mitigation Measures	Mitigation Status
51	Value of Community Resources	NICTD will conduct ongoing coordination and collaboration with community stakeholders and local elected officials to mitigate impacts that would diminish the value of community resources or pose a nuisance to residents.	Coordination is ongoing through municipal meetings and other communications. Meetings and workshops with the Town of Munster have been held to finalize the new station improvements proposed by Munster. NICTD attended a community meeting in South Hammond on 10/13/22 to provide information about the project and answer questions.



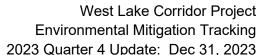


Number	Neighborhoods and Community Resources Requiring Mitigation	Mitigation Measures	Mitigation Status
52	Access to Neighborhoods, Businesses, Medical Facilities, and Emergency Facilities	Work zone traffic-control plans will be coordinated with agencies having jurisdiction over and/or maintenance responsibility for affected roadways. The plans will identify requirements for maintaining access to neighborhoods, businesses, medical facilities, and emergency facilities.	The Maintenance of Traffic and Transportation Management Plans have been submitted to the local municipalities for review and approval. Advanced notification is submitted to the municipalities prior to any closures or detours. The Municipalities coordinate directly with transit authorities. Approved plans identify requirements for maintaining access to neighborhoods, businesses, medical and emergency facilities during construction.
53	Visual Changes, Noise & Vibration Levels, Dust, and Fumes	BMPs for minimizing visual changes, noise and vibration levels, dust, and fumes and for maintaining safety of construction sites will be implemented including those from United States Environmental Protection Agency (USEPA).	BMP's has been addressed in the various Appendixes of the Comprehensive Environmental Protection Plan. These include the Contaminated Media Management Plan, the Hazardous Waste Operations, Safety and Health Plan, the Dust Control and Odor Control Plan, the Off-road Diesel Equipment Emission Control Plan and the Construction Noise and Vibration Management Plan.

Number	Cultural Resources Requiring Mitigation	Mitigation Measures	Mitigation Status
54	Memorandum of Understanding	Implement the December 12, 2017 Section 106 MOA. Mitigation measures will include:	NICTD completed documentation of the OK Champion Building prior to demolition of the building. NICTD's consultant will design an exhibit focused on the history of the O.K. Champion Building and highlighting the industrial development of Hammond as outlined in the 12/17 Memorandum of Agreement. NICTD plans to hire a firm to develop the content of the exhibit in 2023. The exhibit would be installed within one year of completing construction.



Number	Cultural	Mitigation	Mitigation
	Resources	Measures	Status
	Requiring Mitigation		
			NICTD has contacted the owner of the P.H. Mueller
			Sons Hardware building to complete research and photography required for a National Register of Historic
			Places nomination.
			Archaeology finds during construction are included in
			Archaeology finds during construction are included in the Design-Builder's Environmental Management Plan
			and will be followed if any discoveries are made.
		Prior to any alterations to or demolition of the OK Champion Building, Historic American Building	
55	OK Champion Building	Survey documentation of the existing building will be	[Reference Item #54 Mitigation Status.]
55	Demolition	completed by a Secretary of the Interior-qualified	[Reference item #04 Milligation Status.]
		professional in history or architectural history (36 CFR Part 61).	
		A public exhibit discussing the history and context of	
		the OK Champion Building, specifically highlighting the industrial development of Hammond, will be	
		designed in consultation with a qualified historian	
	OK Champion	who meets the Secretary of the Interior's Professional Qualification Standards (36 CFR Part	
56	Building History	61) and who will assess the context and	[Reference Item #54 Mitigation Status.]
	Preservation	presentation to ensure that the important history and	
		associations that contribute to the significance of the property are incorporated into the exhibit. FTA,	
		NICTD, and the Indiana SHPO retains this	
		obligation.	
	P.H. Mueller Sons	A National Register of Historic Places (NRHP) nomination for the P.H. Mueller Sons Hardware	
57	Hardware Building	Building at 416–418 Sibley Street in Hammond will	[Reference Item #54 Mitigation Status.]
	Nomination	be completed. FTA, NICTD, and the Indiana SHPO retains this obligation.	
		The State Archaeologist at the Indiana State	
		Historic Preservation Office (SHPO), represented by the INDNR Division of Historic Preservation and	
		Archaeology (DHPA), reviewed and concurred with	





			2023 Quarter 4 Opuale. Dec 31, 2023
Number	Cultural Resources Requiring Mitigation	Mitigation Measures	Mitigation Status
		the Oak Hill Cemetery Development Plan on December 8, 2017. In accordance with the Memorandum of Agreement (MOA) between FTA, NICTD, and Indiana SHPO, if any prehistoric or historic archaeological artifacts or human remains are discovered during construction:	
58	Prehistoric or Historic Archaeological Artifacts or Human Remains	All work would cease immediately.	Work shall cease immediately, and the proper notifications will be provided.
59	Prehistoric or Historic Archaeological Artifacts or Human Remains	The SHPO and the County Coroner would be contacted.	[Reference Item #54 Mitigation Status.]
60	Human Burial Remains	All state and federal laws regarding human burial remains would be followed, including state law (Indiana Code 14-21-1-27 and -29), that require the discovery be reported to the INDNR within 2 business days.	If any human burial remains are encountered, all laws will be followed, and notification will be provided.

Number	Visual Resources Requiring Mitigation	Mitigation Measures	Mitigation Status
61	Operational Effects on the Visual Environment	Operational effects on the visual environment will be minimized or mitigated through high-quality design and construction.	Landscape design elements have been used throughout the project to minimize the visual impact of the project. These elements are shown in the civil design plans.
62	Visual Aesthetics	NICTD will coordinate with the local communities and responsible agencies to create visual design guidelines for the Project, such as through the	Landscape design elements have been used throughout the project to adhere to the local landscape ordinances, with exceptions taken within NICTD owned parking lots





Number	Visual Resources Requiring Mitigation	Mitigation Measures	Mitigation Status
		selection of landscape treatments, which will be consistent with applicable local policies and will be compatible with the character of the affected community.	for the purpose of meeting FFGA required parking space #s. These elements are shown in the civil design plans.
63	Visual Effects	NICTD will coordinate with affected viewers and will consider strategies to avoid or minimize and mitigate visual effects.	The Design Builder has presented plans to the local Authorities Having Jurisdiction (AHJs) for feedback on site and landscaping designs that would affect the neighbors of projects and have incorporated the feedback as feasible into the design packages.
64	Short-term Construction Effects	Short-term construction effects will be minimized or mitigated by carefully managing construction activities, including minimizing lighting during nighttime work, limiting work to daytime hours in the vicinity of particularly sensitive receptors, and restoring staging areas following Project completion.	The Environmental Compliance and Mitigation Plan (Exhibit A of the CEPP) addresses the issue of managing construction activities to minimize impacts. The contractors will comply with the requirements.

Number	Safety and Security Requiring Mitigation	Mitigation Measures	Mitigation Status
65	Safety, Security and Emergency Preparedness	A NICTD will implement a Safety and Emergency Preparedness Plan (SEPP) and a Safety and Security Management Plan (SSMP) to consider safety and security, operational staff training, and emergency response measures.	NICTD has developed a Safety and Emergency Preparedness Plan and Safety and Security Management Plan.
66	Safety and Security During Project Construction and Operations	NICTD police and local law enforcement will maintain safety and security during Project construction and operations.	The Project Team is in constant communication with NICTD police and Local law enforcement for any issues arising during construction.





Number	Safety and Security Requiring Mitigation	Mitigation Measures	Mitigation Status
67	Potential Risks in Station Areas	To reduce potential risks in station areas, NICTD will include security cameras and will work closely with municipal police services to develop and implement measures to deter loitering and criminal activity.	Security cameras have been included in all station parking lot plans to reduce potential risks at stations.
68	Pedestrian Safety in Station Areas	Pedestrian safety in station areas will be enhanced through improved intersections and crosswalks in key locations.	Pedestrian crossings have been included in plans adjacent and within the parking lots to provide the enhanced areas for pedestrian travel.
69	Pedestrian Safety at Munster/Dyer Main Street Station	Pedestrian safety at Munster/Dyer Main Street Station will be enhanced by constructing a pedestrian underpass under the CSX railroad from the "Park-and-Ride" lot to allow access to the platform. At this station, a pedestrian bridge will also be constructed over the station driveway to allow platform access from the south.	Both a pedestrian underpass and a pedestrian bridge over Main Street from the SE parking lot have been included in the project plans.
70	Pedestrian Safety at the Hammond Gateway Station	Pedestrian safety at the Hammond Gateway Station will be accommodated by a paved plaza area under the elevated Project track to access the SSL platform from the parking lot to the south.	A paved pedestrian crossing has been included in the Hammond Gateway Station parking lot plans for providing access to the SSL.
71	Road Closures, Lane Closures, Bridge Construction, Excavations, Access Control, Worker Safety, Public Safety and other Relevant Safety Topics	NICTD will develop and implement a Construction and Site Safety Plan to address key topics including road closures, lane closures, bridge construction, excavations, access control, worker safety, public safety, and other relevant safety topics.	The Project's Safety and Health Plan address the topics of road closures, lane closures, bridge construction, excavations, access control, worker safety, public safety, and other relevant safety topics.



Number	Safety and Security Requiring Mitigation	Mitigation Measures	Mitigation Status
72	Security of Construction Site and Staging Areas	NICTD will provide construction barriers, signs, and fences to secure construction sites and staging areas and will evaluate the need for additional security measures such as security personnel.	Construction barriers, signs and fences have been erected. Areas are being constantly evaluated for any additional security measures necessary.
73	Temporary Road Closures	If temporary road closures are necessary, advance notice will be provided to neighbors and local businesses, and alternative routes and detours will be clearly identified. To minimize inconvenience to the local population, the duration of closures will be limited to the extent feasible.	Transportation Management Plans have been submitted to the local municipalities for review and approval. These plans include alternative routes and detours. Temporary road closures are posted to the project website. Advanced notifications are provided to the neighbors and local businesses via fliers and door to door notifications.
74	Freight Railroad Access, Safety and Operations	NICTD will comply with each freight railroad operator's access, safety, and operational requirements during Project construction on or near the respective freight railroad operator's property.	NICTD and their subcontractors have adopted all freight rail operators' policies with respect to access, safety and operational requirements into their policies. A 'Railroad Safety Plan' has been created for this project and is updated monthly.

Number	Environmental Justice Requiring Mitigation	Mitigation Measures	Mitigation Status
75	Displaced Owners	NICTD will work with displaced business owners to (1) identify preferred relocation options and prepare for a smooth transition to a new location for both the business and its employees and (2) provide information to the communities where businesses will be displaced about the businesses' new locations, with transit options to access the new business location and/or other options to meet their needs.	All offer packages were presented with all required state and federal documentation. A mutually agreeable vacating time was identified through the process. NICTD is working diligently to resolve business relocations and have provided assistance to businesses to complete relocations. All relocation offers have been accepted.

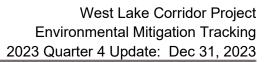


Number	Environmental Justice Requiring Mitigation	Mitigation Measures	Mitigation Status
76	Access to Businesses, Noise & Dust Control, Communication	NICTD will: (1) develop construction staging plans that maintain access to all businesses during construction to the extent possible, (2) incorporate noise- and dust-control measures that minimize environmental effects on businesses adjacent to project construction activities, and (3) continually communicate with affected businesses prior to and during construction to understand and address their needs and concerns.	The Project's Construction Plans and Transportation Management Plans have been submitted to the local municipalities for review and approval. These include construction staging plans that show access will be maintained to all business during construction. Constant communication will be provided directly to affected businesses per these documents. NICTD's plans have taken into account minimizing impacts to local businesses regarding access and noise and dust control. A 'Dust and Odor Control Plan' and a 'Construction Noise and Vibration Management Plan' have been included as Appendixes to the Comprehensive Environmental Protection Plan.

Number	Noise Requiring Mitigation	Mitigation Measures	Mitigation Status
		Receiver-based treatments will be applied as follows:	
77	2 3 Single-Family Homes in Dyer / Munster	For 2 3 single-family homes in Dyer, between mileposts (MP) 61.5 and 61.6	Property owners of 2 homes were contacted by NICTD for determining the treatments needed at the residence. After the issuance of the FEIS, one (1) additional home was built on a previously undeveloped property. For residents agreeing to mitigation steps, NICTD will prepare field acoustic measurement procedures to determine appropriate abatement measures. These procedures will be presented to homeowners and the acoustic measurement work will be scheduled.
		400 Knightbridge Place	Homeowner agreed to field acoustic study.

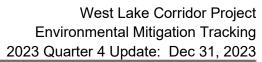


Number	Noise Requiring Mitigation	Mitigation Measures	Mitigation Status
		408 Knightbridge Place	Homeowner agreed to field acoustic study.
		417 Knightbridge Place	Homeowner did not respond to NICTD's notifications. NICTD will reach out to the homeowner with a final communication. This communication will state a non-response is considered a 'no' response to a field acoustic study being performed at their residence.
78	5 Single-Family Homes in Hammond	For 5 single-family homes in Hammond, between MP 66.9 and 67.2	Property owners of 5 homes have been contacted by NICTD for determining the treatment needed at their residences. For residents agreeing to mitigation steps, NICTD will prepare field acoustic measurement procedures to determine appropriate abatement measures. These procedures will be presented to homeowners and the field work will be scheduled.
		403 Detroit Street	Homeowner declined mitigation measures.
		403 Lewis Street	Homeowner did not respond to NICTD's notifications. NICTD will reach out to the homeowner with a final communication. This communication will state a non-response is considered a 'no' response to a field acoustic study being performed at their residence.
		404 Lewis Street	The homeowner's response was unclear. NICTD will reach out to the homeowner for further clarification.
		404 Waltham Street	Homeowner agreed to field acoustic study.
		406 Highland Street	Homeowner agreed to field acoustic study.
		Barriers ranging in height from 4 to 5 feet above top-of-rail will be constructed as follows:	





Number	Noise Requiring Mitigation	Mitigation Measures	Mitigation Status
		In Munster:	
79	Noise between MP 63.4 and 63.6	Between MP 63.4 and 63.6, a barrier approximately 1,210 feet long on the eastern side of the Project alignment	Permanent noise barriers were incorporated into the civil design plans and have been constructed for this area.
80	Noise between MP 63.7 and 63.9	Between MP 63.7 and 63.9, a barrier approximately 1,330 feet long on the western side of the Project alignment.	Permanent noise barriers were incorporated into the civil design plans and have been constructed for this area.
		In Hammond:	
81	Noise between MP 65.3 and 65.5	Between MP 65.3 and 65.5, a barrier approximately 580 feet long on the western side of the Project alignment.	Permanent noise barriers were incorporated into the civil design plans and have been constructed for this area.
82	Noise between MP 66.3 and 66.4	Between MP 66.3 and 66.4, a barrier approximately 700 feet long on the eastern side of the Project alignment.	Permanent noise barriers were incorporated into the civil design plans and have been constructed for this area.
83	Noise During Construction	NICTD will include noise performance specifications in the construction contract documents and will develop a construction noise management plan.	A Noise and Vibration Management Plan has been developed and included as Appendix I of the Comprehensive Environmental Protection Plan. The Contractor will minimize noise impacts when possible and has engaged a consultant to monitor construction noise.
84	Noise and Vibration Control	Appropriate noise- and vibration-control measures and BMPs will be implemented by NICTD to minimize any potential temporary impacts during construction of the Project.	Noise and vibration control measures and BMPs are identified in the Construction Noise and Vibration Management Plan (Appendix I of the CEPP). Control measures and BMP's will follow the requirements of the document to minimize impacts.
85	Safety, Noise and Vibration	For safety, noise, and vibration concerns that would disrupt land use patterns, mitigation measures will include noise barriers or receiver-based treatments to specific buildings, ballast mats, sleeper pads or	Noise and vibration mitigation measures are addressed in the CEPP, Appendix I (Construction Noise and Vibration Management Plan).





Numbe	Noise Requiring r Mitigation	Mitigation Measures	Mitigation Status
		other track support system modifications as described in the evaluations for those resources in Sections 4.8, 5.2, and 5.3 of the FEIS.	
86	Noise and Vibration	Noise and vibration mitigation measures will include noise barriers or receiver-based treatments to specific buildings, ballast mats, sleeper pads or other track support system modifications.	Noise and vibration mitigation measures are addressed in the CEPP, Appendix I (Construction Noise and Vibration Management Plan). Mitigation measures have been incorporated as appropriate.

Number	Vibration Requiring Mitigation	Mitigation Measures	Mitigation Status
87	Vibration between MP 63.7 and 63.9	Between MP 63.7 and 63.9 in Munster, ballast mats or other track support system modifications will be implemented. This treatment will extend the length of one full trainset on either side of the affected receptor, which will result in approximately 2,360 feet of treatment.	Ballast mats are included in the track design plans and will be installed during construction.
88	Vibration between MP 66.3 and 66.4	Between MP 66.3 and 66.4 in Hammond, ballast mats or other track support system modifications will be implemented. This treatment will extend the length of one full trainset on either side of the affected receptor, which will result in approximately 1,360 feet of treatment.	Ballast mats have been shown in the track design plans for this area.
89	Vibration Limits during Construction	NICTD will include vibration performance specifications and will specify vibration limits for construction activities in the construction contract documents.	A Noise and Vibration Management Plan has been developed and included as Appendix I of the Comprehensive Environmental Protection Plan.



Number	Vibration Requiring Mitigation	Mitigation Measures	Mitigation Status
90	Vibration during Construction	NICTD will develop a construction vibration management plan.	A Noise and Vibration Management Plan has been developed and included as Appendix I of the Comprehensive Environmental Protection Plan.

Number	Air Quality Requiring Mitigation	Mitigation Measures	Mitigation Status
91	Dust, Work Zone Traffic and Diesel Emissions	NICTD will be required to prepare and implement a dust-control plan, a work zone traffic-management plan, and a strategy to control emissions from diesel-powered equipment.	A Dust Control and Odor Control Plan (Appendix G of the CEPP), Transportation Management Plans and Off- road Diesel Equipment Emission Control Plan (Appendix H of the CEPP) have been implemented for this project.
92	Construction Equipment Emissions	Limit idling of construction equipment during periods of inactivity.	A Dust Control and Odor Control Plan (Appendix G of the CEPP), Transportation Management Plans and Off- road Diesel Equipment Emission Control Plan (Appendix H of the CEPP) have been implemented for this project.
93	Construction Equipment	Maintain construction equipment in proper working condition.	A Dust Control and Odor Control Plan (Appendix G of the CEPP), Transportation Management Plans and Off- road Diesel Equipment Emission Control Plan (Appendix H of the CEPP) have been implemented for this project.
94	Fugitive Dust	Use water or other dust suppressants to ensure that fugitive dust does not leave the construction site.	A Dust Control and Odor Control Plan (Appendix G of the CEPP), Transportation Management Plans and Off- road Diesel Equipment Emission Control Plan (Appendix H of the CEPP) have been implemented for this project.
95	Dust from Construction Vehicles	Limit the speed of construction vehicles on unpaved areas.	A Dust Control and Odor Control Plan (Appendix G of the CEPP), Transportation Management Plans and Off- road Diesel Equipment Emission Control Plan



Number	Air Quality Requiring Mitigation	Mitigation Measures	Mitigation Status
			(Appendix H of the CEPP) have been implemented for this project.
96	Spills and Dirt Tracking onto Roadways	Promptly clean up spills and dirt tracked onto paved roads.	A Dust Control and Odor Control Plan (Appendix G of the CEPP), Transportation Management Plans and Off- road Diesel Equipment Emission Control Plan (Appendix H of the CEPP) have been implemented for this project. These plans address spills and dirt tracking.
97	Nuisance to Residents	NICTD will require the construction contractor to monitor construction activities near residential areas to help ensure that construction does not become a nuisance to nearby residents.	Dust and Noise monitoring is ongoing during construction and monthly reports are generated. The Contractor will monitor for compliance with set limits and will perform corrective actions if exceedances are detected.

Number	Energy Requiring Mitigation	Mitigation Measures	Mitigation Status
98	Fuel Usage from Trucks and Construction Equipment	NICTD will require the construction contractor to limit idling of machinery and optimize construction methods and staging areas in order to reduce fuel use in trucks and construction equipment.	The Off-road Diesel Equipment Emission Control Plan (Appendix H of the CEPP) have been implemented for this project. This plan limits the idling of machinery and optimizes the construction methods to reduce fuel used in trucks and construction equipment.





Number	Soils, Geologic Resources, and Farmlands Requiring Mitigation	Mitigation Measures	Mitigation Status
99	Soil Erosion	Soil erosion will be minimized through the implementation of BMPs and erosion and sediment control plans.	A Stormwater Pollution Prevention Plan and Landscaping Plans have been implemented to control sediment and minimize erosion.
		The Project will comply with applicable permit conditions:	
100	INDNR Recommendations	NICTD will follow INDNR recommendations where appropriate, including revegetation, clearing of trees and brush, stabilizing soils with temporary vegetation, debris and materials management, use of erosion controls, and application of seed mixes on disturbed areas at the time of restoration.	INDNR's recommendations have been incorporated into the Project's plans and specifications.
101	Suitability of Soils from On-site Materials	On-site soil and geotechnical investigations will be completed by NICTD to identify soils within the Project footprint showing limitations for suitability. Soils with limited suitability will require additional engineering and special design in order to minimize poor performance and high maintenance.	Geotechnical report has identified locations of poor soil performance and additional stability recommendations have been implemented as necessary in these locations.

Number	Water Resources Requiring Mitigation	Mitigation Measures	Mitigation Status
102	Fill within the Jurisdictional Wetlands	Only fill of jurisdictional wetlands within the construction limits requires mitigation. A total of 3.43 acres of wetlands would be affected by the Project in the USACE NEPA concurrence letter dated January 9, 2018 (Appendix D of the FEIS), USACE stated that jurisdictional palustrine emergent wetlands would be required to be mitigated at a	NICTD provided the required compensatory mitigation by purchasing emergent wetland and forested wetland credits as part of the Indiana Department of Natural Resources in-lieu fee program. The wetland credits were used for compensatory mitigation in the Calumet- Dunes Service area.





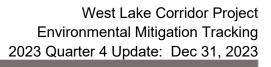
Number	Water Resources Requiring Mitigation	Mitigation Measures	Mitigation Status
		minimum 1.5:1 ratio and jurisdictional palustrine forested wetlands would need to be mitigated at a 3:1 ratio. Based on these mitigation ratios, a minimum of 6.56 acres of wetland mitigation will be provided to ensure no net loss of wetlands.	
103	Grand Calumet & Little Calumet River Channel Impacts	Track that spans the Grand Calumet River and Little Calumet River will have no piers or abutments in the river channel.	Bridge design plans have been completed for BR107 and do not include any piers or abutments in the river channel.
104	Little Calumet River Channel Impacts	The relocated Monon Trail bridge will use new support structures that will fully span the river. No abutments, piers, or sheet pile walls will be constructed in the river channel.	Bridge design plans have been completed for BR107A and do not include any piers, abutments or sheet pile walls in the river channel.
105	Well near Munster/Dyer Main Street Station	The well near Munster/Dyer Main Street Station will be acquired by NICTD and will be properly capped and abandoned.	Addressed in the CEPP, Appendix A: Environmental Compliance and Mitigation Plan. Per NICTD, the well near the in Munster/Dyer Main Street Station has been acquired and mitigated.
106	Sediment, Heavy Metals and Other Pollutants	In addition to detention facilities, other practices such as vegetated basins/buffers, infiltration basins, and bioswales will be evaluated to minimize transport of sediment, heavy metals, and other pollutants.	Addressed in the SWPPP/Erosion and Sediment Control Plan. The Contractor will monitor for compliance.
107	Watershed Release Rate	Necessary regional stormwater detention storage per watershed will be developed to ensure that the overall watershed release rate to the designated waterway crossings is not increased.	Addressed in the SWPPP/Erosion and Sediment Control Plan. The Contractor will monitor for compliance.
108	Displacement of Soil and Other Sediments via	Erosion- and sediment-control plans will be included with the contract drawings to prevent or reduce the displacement of soil and other sediments via stormwater runoff within the land development area.	Addressed in the SWPPP/Erosion and Sediment Control Plan. The Contractor will monitor for compliance.



	Number	Water Resources Requiring Mitigation	Mitigation Measures	Mitigation Status
		Stormwater Runoff		

Number	Biological Resources Requiring Mitigation	Mitigation Measures	Mitigation Status
109	State-listed Plant Species	State-listed Plant Species: INDNR did not suggest any long-term mitigation for state-listed plant species. However, measures were taken to avoid potential impacts to Bebb's sedge during Project design. Bebb's sedge can grow only in wetland habitats, and impacts to wetlands were avoided where possible.	Addressed in the IDEM Section 401 Water Quality Certification (Wetlands) permit and the City of Hammond Floodplain Development Permits. Deign has minimized impacts to wetlands where possible and Contractor will comply will permits and restrictions.
110	Woodland Habitat	Woodland Habitat: To mitigate the loss of trees as a result of Project construction, NICTD will continue to coordinate with INDNR regarding the appropriate mitigation for tree replacement. NICTD will comply with INDNR's tree-replacement guidelines.	Addressed in the CEPP, Appendix A: Environmental Compliance and Mitigation Plan and the Landscaping Plans. Tree replacement has been designed into the project to comply with INDNR's guidelines.

Number	Hazardous Materials Requiring Mitigation	Mitigation Measures	Mitigation Status
111	Use, Storage and	NICTD's safety plan will establish procedures and	Addressed in the CEPP, Appendix A: Environmental
	Maintenance of	staff training for proper use, storage, and	Compliance and Mitigation Plan; Appendix B:
	Equipment and	maintenance of equipment and disposal of	Environmental Protection Training Plan; Appendix C:
	Disposal of	regulated materials.	Contaminated Media Management Plan; and Appendix





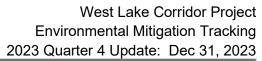
Number	Hazardous Materials Requiring Mitigation	Mitigation Measures	Mitigation Status
	Regulated Materials		D: Hazardous Waste Operations, Safety and Health Plan. Contractor will comply will all restrictions.
112	Disposal of Regulated Materials Generated	All regulated materials generated as part of maintenance will be disposed of in accordance with state and local guidelines.	A Soil Management Plan and Area of Concern Work Plans have been developed for the Project. Regulated materials generated are being disposed of in accordance with state and local guidelines.
113	Contamination Identified in Phase II ESA at AOC's 2, 3 and 4.	To address contamination identified in the Phase II Environmental Site Assessment (ESA) at Areas of Concern (AOCs) 2, 3, and 4, a Contaminated Media Management Plan and Health and Safety Plan will be prepared by NICTD and will include special provisions beyond normal construction recommendations. These provisions may include detailed handling and disposal requirements and additional safety measures to limit worker exposure to contaminated media.	A Contaminated Media Management Plan (Appendix C of the CEPP) and a Health and Safety plan have been developed. Additionally, Environmental Work Plans for the AOC's and a Soil Management Plans have also been created to address the requirements. Regulated materials generated are being disposed of in accordance with state and local guidelines.
114	AOC 2 Additional Coordination	NICTD will provide additional coordination of construction activity and mitigation measures at AOC 2 (Northern Indiana Public Service Company (NIPSCO) Corporation manufactured gas plant site) since the property is undergoing active remediation with engineering controls in place.	NICTD provided utility information to designers, and plans were reviewed by NIPSCO. Coordination with NIPSCO is ongoing during the course of construction .
115	Protective Cap within the Grand Calumet River along the northern side of AOC 2.	Disturbance of the protective cap installed by USEPA, located within the Grand Calumet River and along the northern side of AOC 2, will be avoided during construction and operation by NICTD.	The project has been designed so that there are no disturbances to the protective cap. The contractor will follow the structural and civil designs to avoid any impacts to this protective cap.
116	Subsurface Investigation of AOC 1 and 5	Prior to property acquisition and construction, NICTD will provide subsurface investigation of AOC 1 and 5 after site access is granted. These sites will	NICTD completed subsurface investigations at AOC 1 and 5. Design-Builder is responsible for any mitigation






	Number	Hazardous Materials Requiring Mitigation	Mitigation Measures	Mitigation Status
			be evaluated relative to the original work plan submitted for the Phase II ESA for the Project. Any remediation and construction safety measures needed following the investigation will be incorporated with the construction plans.	and remedial work and will incorporate the work into the construction plans.
	117	Inactive Water Wells, Underground Storage Tanks or Hazardous Materials/Wastes	If inactive water wells, underground storage tanks, or hazardous materials/wastes are encountered during Project planning or construction, Project construction will cease and they will be properly closed and removed in accordance with state and local requirements.	Project Team will comply. If any inactive water wells, underground storage tanks, or hazardous materials/wastes are encountered during Project planning or construction, Project construction will cease and they will be properly closed and removed in accordance with state and local requirements.

Number	Utilities Requiring Mitigation	Mitigation Measures	Mitigation Status
118	Utility Facilities Conflicting with the Project	NICTD will coordinate with public and private utility owners to identify utility facilities that would conflict with the Project and to develop conceptual plans and cost estimates for the expected relocation, replacement, or protection of such utilities.	On-going coordination is occurring with the 3rd party utility owners who facilities are impacted by WLC construction through bi-weekly meetings and review of design plans for conflict resolution. All 3rd party designs and as-builts get reviewed for compatibility with the proposed WLC designs and comments are provided for ensuring conflicts are mitigated.
119	Overhead Power Line Conflicts	Where the Project would conflict with overhead power lines, the lines will be raised by the utility owner to ensure vertical clearance from the track.	NICTD has been coordinating with all major and minor utilities as well as with municipalities. Third party agreements have been executed prior to construction. NIPSCO relocations continue and has or will raises its power lines to achieve required clearance over WLC.
120	Additional Conflicts Coordination	Ongoing coordination will continue as the engineering phase progresses to identify additional conflicts and minimize service disruptions, in	For information only. No response or action is required.





Number	Utilities Requiring Mitigation	Mitigation Measures	Mitigation Status
		coordination with utility owners and appropriate local agencies.	
121	Existing Utility Surveys	Existing utilities will be surveyed during the engineering phase and efforts will be made to avoid or limit conflicts with existing utilities when practical. Where the Project may conflict with existing utilities, the utilities will be protected in place, relocated, replaced, or abandoned (if possible) in consultation with the utility owner.	Surveying took place during initial phases of design to positively locate the existing site utilities and determine the conflicts that exist for proposed infrastructure. Relocation plans have been developed for all known conflicts or have been presented to the 3rd party owner/representative for development of their own relocation plans.
122	Utility Relocation Relocations	Where relocation would be required, efforts will be made to consolidate existing utilities where practical as permitted by the utility owners.	For information only. No response or action is required.
123	Utility Service Outages	To the extent possible, NICTD will minimize utility service outages and schedule them with the utility owner and customers such that they will present the least inconvenience. Special measures may be incorporated to ensure continuous service to life safety functions such as hospitals, fire protection, emergency response, and other facilities providing critical support such as private medical offices/care facilities	Contractor is responsible for minimizing utility service outages and scheduling them with utility owners. This ongoing coordination is conducted during the bi-weekly utility coordination meeting.
124	Utility Service Locating	Prior to any construction, NICTD will use the Indiana utility-locating service (811now.com) to identify and mark underground utilities within the Project footprint.	Prior to any construction, all contractors are required to call utility-locating services.
125	Utility Company and Customer Coordination	NICTD will continue to coordinate with utility companies and customers throughout the Project to minimize temporary effects during construction.	Bi-weekly coordination meetings are conducted with the utility companies to schedule and minimize disruptions of service.
126	Planned Service Interruptions	Planned service interruptions will be limited in duration and geographic area. NICTD will provide those affected with advance notification.	The design documents minimized the number of affected utilities to the extent possible. Any service interruptions are coordinated with the individual utility





Number	Utilities Requiring Mitigation	Mitigation Measures	Mitigation Status
			companies which in turn provide advanced notifications to their affected clients.
127	Project Construction, Education and Outreach	NICTD will develop a project construction, education, and outreach plan that will identify how NICTD will educate the public and stakeholders about ongoing and upcoming construction and construction impacts.	A Communications and Public Outreach Plan has been developed by NICTD, its Construction Manager, and Design-Builder, and will continue to be implemented throughout construction. The Plan is a living document and will be revised as appropriate.

Number	Secondary and Cumulative Impacts Requiring Mitigation	Mitigation Measures	Mitigation Status
128	Cumulative Effects of the Project and the Chicago Street Improvement Project	NICTD and the City of Hammond will coordinate to assess and address the potential cumulative effects of the Project and the Chicago Street Improvement Project on the north Hammond residential area.	Meetings between NICTD and City of Hammond were conducted to coordinate between the Project and the Chicago Street Improvement Project. Work has been completed for the Chicago Street Improvement Project.
129	New or Ongoing Projects Coordination	NICTD will make every reasonable effort to coordinate with other project sponsors on new or ongoing projects in or near the Project area to avoid or minimize and mitigate the Project's role in potentially causing cumulative effects in affected communities.	Contractor is responsible for communicating and coordinating with project sponsors in the event of a new project. On-going discussions are occurring with the local authorities having jurisdiction about known overlapping public works projects to mitigate work overlap as allows.
130	Secondary and Cumulative Impacts	To ensure that noise levels at sensitive receptors are not adversely increased, construction of the Project will be coordinated with nearby projects.	Noise and vibration mitigation measures are addressed in the CEPP, Appendix I (Construction Noise and Vibration Management Plan). The Contractor's environmental consultant is performing noise monitoring during construction near sensitive receptor locations.



Number	Resources Requiring Mitigation	Mitigation Measures	Mitigation Status
131	Resources	The loss of the OK Champion Building will be documented, and an appropriate display or interpretive material depicting the OK Champion Building will be prepared. In addition, a nomination to the National Register of Historic Places will be prepared for the P.H. Mueller Sons Hardware Building.	Historic property documentation of the OK Champion building was approved by NPS on 12/31/20 and has been archived as stipulated in the Memorandum of Agreement. NICTD has contacted the owner of the Mueller and Sons Hardware Building regarding preparation of a nomination to the National Register of Historic Places; this remains an open item.
132	Resources	The Pennsy Greenway and Path will be treated in a manner that continues their availability for public use after interruptions attributable to construction.	The Pennsy Greenway and Path will be available for use after construction is complete.